## **CHAPTER 7 – REFERENCES**

#### **EXECUTIVE SUMMARY**

None.

## SECTION 1 – INTRODUCTION AND PURPOSE AND NEED

None.

#### SECTION 2 – DESCRIPTION OF THE PROPOSED ACTION AND ALTERNATIVES

- AWEA (American Wind Energy Association). 2011. Industry Statistics. <a href="http://www.awea.org/learnabout/industry\_stats/index.cfm">http://www.awea.org/learnabout/industry\_stats/index.cfm</a>. Accessed September 2011.
- BLM (U.S. Department of the Interior, Bureau of Land Management). 2012. Solar Energy Development Final Programmatic Environmental Impact Statement. <a href="http://solareis.anl.gov/documents/fpeis/Solar\_FPEIS\_Volume\_2.pdf">http://solareis.anl.gov/documents/fpeis/Solar\_FPEIS\_Volume\_2.pdf</a>. Accessed October 12, 2012.
- \_\_\_\_\_. 2011. National Environmental Policy Act Compliance for Utility-Scale Renewable Energy Right-of-Way Authorizations. Instruction Memorandum No. 2011-059. U.S. Department of Interior, BLM, Washington, D.C.
- \_\_\_\_\_\_. 2007. Record of Decision on the Programmatic Environmental Impact Statement on Vegetation Treatments Using Herbicides on Bureau of Land Management Lands in 17 Western States.
  - http://www.blm.gov/pgdata/etc/medialib/blm/wo/Planning and Renewable Resources/veis/dear\_reader\_letter.Par.95872.File.dat/RecordofDecision.pdf. Accessed July 2012.
- \_\_\_\_\_\_. 2005. Final Programmatic Environmental Impact Statement on Wind Energy Development on BLM-Administered Lands in the Western United States. <a href="http://windeis.anl.gov/documents/fpeis/index.cfm">http://windeis.anl.gov/documents/fpeis/index.cfm</a>. Accessed July 2012.
- CEC (California Energy Commission). 2010. Geothermal Energy in California. <a href="http://www.energy.ca.gov/geothermal/">http://www.energy.ca.gov/geothermal/</a>. Accessed September 2011.
- \_\_\_\_\_. 2009. Integrated Energy Policy Report 2009. <a href="http://www.energy.ca.gov/2009publications/CEC-100-2009-003/CEC-100-2009-003-CMF.PDF">http://www.energy.ca.gov/2009publications/CEC-100-2009-003/CEC-100-2009-003-CMF.PDF</a>. Accessed September 2011.
- \_\_\_\_\_. 2008. An Assessment of Biomass Resources in California, 2007. <a href="http://biomass.ucdavis.edu/files/reports/2008-cbc-resource-assessment.pdf">http://biomass.ucdavis.edu/files/reports/2008-cbc-resource-assessment.pdf</a>. Accessed September, 2011.
- CPUC (California Public Utilities Commission). 2011. June 2011: California Solar Initiative 2011 Annual Program Assessment (Legislative Report). <a href="http://www.cpuc.ca.gov/PUC/energy/Solar/apa2011.htm">http://www.cpuc.ca.gov/PUC/energy/Solar/apa2011.htm</a>. Accessed September 2011.
- EERE (Energy Efficiency and Renewable Energy). 2008. Annual Report on U.S. Wind Power Installation, Cost, and Performance Trends: 2008. <a href="http://www.nrel.gov/docs/fy08osti/43025.pdf">http://www.nrel.gov/docs/fy08osti/43025.pdf</a>. Accessed April 2012.
- enXco. 2011a. Desert Harvest Solar Plan of Development. Submitted to Bureau of Land Management Plan Springs-South Coast Field Office, CA. April.

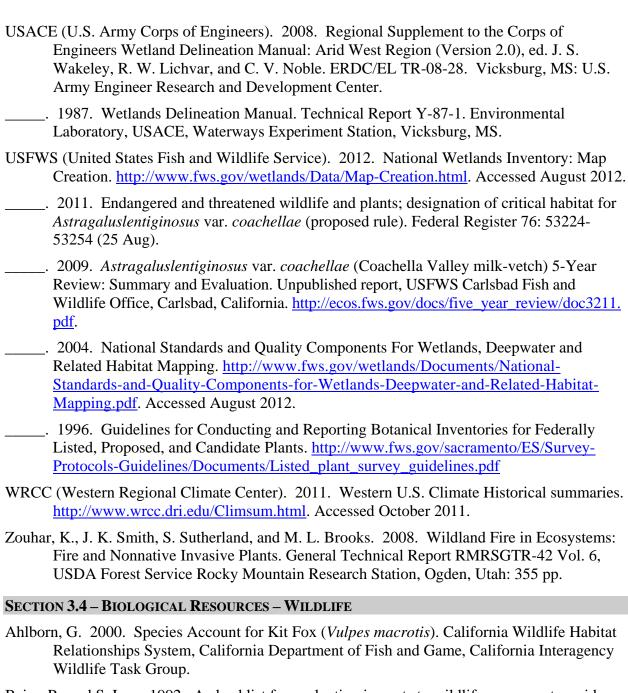
2011b. Responses to Data Request #1. October 5, October 11, October 13.	ober 12, and October
2011c. Response to ROW width request. October 20.	
2011d. Responses to Data Request #2. October 24 and October 25	5.
2011e. Responses to Data Request #3. October 28.	
SECTION 3.1 – INTRODUCTION AND OVERVIEW	
None.	
SECTION 3.2 – AIR RESOURCES	
CARB (California Air Resources Board). 2011a. Ambient Air Quality St ARB Website. <a href="http://www.arb.ca.gov/research/aaqs/aaqs2.pdf">http://www.arb.ca.gov/research/aaqs/aaqs2.pdf</a> . Acco	
2011b. Portable Equipment Frequently Asked Questions. <a href="http://www.perp/perpfaq.pdf">http://www.perp/perpfaq.pdf</a> . Accessed September 2011.	w.arb.ca.gov/portable/
2011c. Air Designation Maps available on ARB website. <a href="http://watcheen.ndm.htm">http://watcheen.ndm.htm</a> . Accessed September 2011.	ww.arb.ca.gov/desig/
2011d. ARB Top 4 Measurements and Days Above the Standard. gov/adam/topfour/topfour1.php	http://www.arb.ca.
2008a. Advisory Number 377: New Idling Limits for Owners, Op Lessees of In-Use Off-Road Diesel Vehicles, Effective 6/15/08. <a href="https://doi.org/10.1007/jhtm.new.new.new.new.new.new.new.new.new.new&lt;/td&gt;&lt;td&gt;&lt;/td&gt;&lt;/tr&gt;&lt;tr&gt;&lt;td&gt; 2008b. Written Idling Policy Guidelines. &lt;a href=" http:="" nordiesel.htm"="" www.arb.ca.gov="">http://www.arb.ca.gov/nordiesel.htm</a> . Accessed September 2011.	nsprog/ordiesel/
DFG (California Department of Fish and Game). 2007. <i>California Wildlig Challenges</i> . <a href="http://www.dfg.ca.gov/wildlife/WAP/docs/report/full-August 2012.">http://www.dfg.ca.gov/wildlife/WAP/docs/report/full-August 2012.</a>	,
IMPROVE (Interagency Monitoring of Protected Visual Environments). 2 Resources. <a href="http://vista.cira.colostate.edu/improve/Data/IMPROVE">http://vista.cira.colostate.edu/improve/Data/IMPROVE</a> Accessed September 2011.	
McAuliffe, Joseph R. 2011. Desert Soils. <a href="http://www.desertmuseum.org/soils.php">http://www.desertmuseum.org/soils.php</a> . Accessed September 2011.	books/nhsd_desert_
SCAQMD (South Coast Air Quality Management District). 2005. Rule 4 <a href="http://www.aqmd.gov/rules/reg/reg04/r403.pdf">http://www.aqmd.gov/rules/reg/reg04/r403.pdf</a> . Accessed Septemb	9
USEPA (United States Environmental Protection Agency). 2011a. Currer Nonattainment Areas for All Criteria Pollutants. <a href="http://www.epa.goancl.html">http://www.epa.goancl.html</a> . Accessed September 2011.	•
2011b. Clean Air Status and Trends Network (CASTNET). <a href="http://index.jsp">http://index.jsp</a> . Accessed September 2011.	/java.epa.gov/castnet/

WRCC (Western Regional Climate Center). 2011. Twenty Nine Palms California: NCDC 1981-2010 Monthly Normals. <a href="http://www.wrcc.dri.edu/cgi-bin/cliMAIN.pl?catwen+sca">http://www.wrcc.dri.edu/cgi-bin/cliMAIN.pl?catwen+sca</a>. Accessed August 2012.

## SECTION 3.3 – BIOLOGICAL RESOURCES – VEGETATION

- Baldwin, B. G., S. Boyd, B. J. Ertter, R. W. Patterson, T. J. Rosatti, D. Wilken, and M. Wetherwax (eds.). 2002. The Jepson Desert Manual: Vascular Plants of Southeastern California. University of California Press, Berkeley, California.
- Bell, D. 2009. Noteworthy collection Riverside County, California (*Cynanchumutahense*). Crossosoma 35:96.
- BLM (U.S. Department of the Interior, Bureau of Land Management). 2011a. Desert Sunlight Solar Farm Project California Desert Conservation Area Plan Amendment and Final Environmental Impact Statement. Palm Springs—South Coast Field Office. April.
- \_\_\_\_\_. 2011b. Plan Amendment/Final EIS for the Genesis Solar Energy Project. Palm Springs—South Coast Field Office. May.
- \_\_\_\_\_. 2010a. Plan Amendment/Final EIS for the Palen Solar Power Project. Palm Springs—South Coast Field Office. August.
- \_\_\_\_\_. 2010b. Special status plants. BLM California State Director's Office, Sacramento. <a href="http://www.blm.gov/ca/st/en/prog/ssp.html">http://www.blm.gov/ca/st/en/prog/ssp.html</a>. Accessed 3 Oct 2011.
- \_\_\_\_\_. 2009. Survey Protocols Required for NEPA/ESA Compliance for BLM Special Status Plant Species. BLM, California State Office, Sacramento.
- BLM and CDFG (Bureau of Land Management and California Department of Fish and Game). 2002. Proposed Northern & Eastern Colorado Desert Coordinated Management Plan and Final Environmental Impact Statement. Prepared by the BLM California Desert District Office and the CDFG Inland, Desert and Eastern Sierra Region. July.
- Bossard, C. C., J. M. Randall, and M. C. Hoshovsky (eds.). 2000. Invasive Plants of California's Wildlands. University of California Press, Berkeley. 360 pp. [pp.18-19].
- CDFG (California Department of Fish and Game). 2011. Special Vascular Plants, Bryophytes, and Lichens List. July.
- . 2010. Natural Communities List. September. <a href="http://www.dfg.ca.gov/biogeodata/vegcamp/pdfs/natcomlist.pdf">http://www.dfg.ca.gov/biogeodata/vegcamp/pdfs/natcomlist.pdf</a>. Accessed 6 September 2011.
- . 2009. Protocols for Surveying and Evaluating Impacts on Special Status Native Plant Populations and Natural Communities. CDFG, Sacramento, California. <a href="http://www.dfg.ca.gov/biogeodata/cnddb/pdfs/Protocols\_for\_Surveying\_and\_Evaluating\_Impacts.pdf">http://www.dfg.ca.gov/biogeodata/cnddb/pdfs/Protocols\_for\_Surveying\_and\_Evaluating\_Impacts.pdf</a>
- CNDDB (California Natural Diversity Database). 2011. Rarefind Version 3.1.1. California Department of Fish and Game. Biogeographic Data Branch. Version Date September 03, 2011.
- CNPS (California Native Plant Society). 2011. Inventory of Rare and Endangered Plants (online edition, v8-01a). California Native Plant Society. Sacramento. <a href="http://www.cnps.org/inventory">http://www.cnps.org/inventory</a>. Accessed Aug 2011.

- DeGroot, S. J. 2008. Meet Harwood's woolly-star (*Eriastrumharwoodii*). Fremontia 36(4):15-16.
- EPA (United States Environmental Protection Agency). 2012. Wetlands Definitions. <a href="http://water.epa.gov/lawsregs/guidance/wetlands/definitions.cfm">http://water.epa.gov/lawsregs/guidance/wetlands/definitions.cfm</a>. Accessed August 2012.
- Gowen, D. 2008. New taxa following a reassessment of *Eriastrumsparsiflorum* (Polemoniaceae). Madrono 55:82-87.
- Holland, R. F. 1986. Preliminary descriptions of the terrestrial natural communities of California. California Department of Fish and Game, Sacramento, CA. 156 pp.
- Ironwood (Ironwood Consulting Inc). 2010. Biological Resources Technical Report, Desert Sunlight Solar Farm Project, BLM Case File Number CACA-48649, Riverside County, California. Prepared for Desert Sunlight Holdings, LLC. July 20.
- Laudenslayer and Boggs. 1988. Desert scrub. Pages 114-15 in K. E. Mayer and W. F. Laudenslayer, eds., Guide to Wildlife Habitats of California. California Department of Forestry and Fire Protection, Sacramento, California. 166 pp.
- Laudenslayer, W. F. 1988. Desert 2ash. Pages 112-13 in K. E. Mayer and W. F. Laudenslayer, eds., Guide to Wildlife Habitats of California. California Department of Forestry and Fire Protection, Sacramento, California. 166 pp.
- Lovich, J. E., and D. Bainbridge. 1999. Anthropogenic Degradation of the Southern California Desert Ecosystem and Prospects for Natural Recovery and Restoration. Environmental Management Vol. 24, No. 3, pp. 309–326.
- Morefield, J. D. 2006. *Stylocline*. Pages 450-453 *in* Flora of North America Editorial Committee (eds.), Flora of North America vol. 19. Oxford University Press, New York.
- Munz, P. A. 1974. A Flora of Southern California. University of California Press, Berkeley. 1086 pp.
- Phillips, S. J., and P. W. Comus. 2000. A Natural History of the Sonoran Desert. Arizona-Sonora Desert Museum Press, Tucson, Arizona. 628 pp.
- Roberts, F. M., S. D. White, A. C. Sanders, D. E. Bramlet, and S. Boyd. 2004. Vascular plants of western Riverside County, California: An annotated checklist. F. M. Roberts Publications, San Luis Rey, California.
- Sawyer, J. O. Jr., T. Keeler-Wolf, and J. Evans. 2009. Manual of California Vegetation, 2<sup>nd</sup> ed. Sacramento: California Native Plant Society.
- Schoenherr, A. A., and J. H. Burk. 2007. Colorado Desert vegetation. Pages 657-682 *in* M. G. Barbour, T. Keeler-Wolf and A. A. Schoenherr, eds., Terrestrial Vegetation of California, 3rd ed. University of California Press, Berkeley, California. 712 pp.
- Shreve, F., and I. L. Wiggins. 1964. Vegetation and flora of the Sonoran Desert, vols. 1 and 2. Stanford University Press, Stanford, California.
- Spellenberg, R. 2002. Nyctaginaceae. Pages 376-382 in B. G. Baldwin et al., The Desert Jepson Manual: Vascular Plants of Southeastern California. University of California Press, Berkeley, California. 624 pp.
- Turner, R. M., J. E. Bowers, and T. L. Burgess. 1995. Sonoran Desert Plants: An Ecological Atlas. University of Arizona Press, Tucson.



- Beier, P., and S. Loe. 1992. A checklist for evaluating impacts to wildlife movement corridors. Wildlife Society Bulletin 20:434-440.
- BLM (U.S. Department of the Interior, Bureau of Land Management). 2011a. Record of Decision Desert Sunlight Solar Farm Project and Amendment to the California Desert Conservation Area Land Use Management Plan, Riverside County, California. Palm Springs South Coast Field Office. August.
- \_\_\_\_\_. 2011b. Desert Sunlight Solar Farm Project California Desert Conservation Area Plan Amendment and Final Environmental Impact Statement. Palm Springs—South Coast Field Office. April.

- 2011c. Plan Amendment/Final EIS for the Genesis Solar Energy Project. Palm Springs—South Coast Field Office. May.
  2010a. Plan Amendment/Final EIS for the Palen Solar Power Project. Palm Springs—South Coast Field Office. August.
  2010b. Special Status Animals in California, Including BLM Designated Sensitive Species. Memorandum issued February 8.
  2002. Record of Decision for Approved Northern & Eastern Colorado Desert Coordinated Management Plan, an Amendment to the California Desert Conservation Area Plan 1980. California Desert District. December.
- BLM and CDFG (Bureau of Land Management and California Department of Fish and Game). 2002. Proposed Northern & Eastern Colorado Desert Coordinated Management Plan and Final Environmental Impact Statement. Prepared by the BLM California Desert District Office and the CDFG Inland, Desert and Eastern Sierra Region. July.
- Bolster, B. C., editor. 1998. Terrestrial Mammal Species of Special Concern in California. Draft Final Report prepared by P. V. Brylski, P. W. Collins, E. D. Pierson, W. E. Rainey and T. E. Kucera. Report submitted to California Department of Fish and Game Wildlife Management Division, Nongame Bird and Mammal Conservation Program for Contract No.FG3146WM.
- CBOC (California Burrowing Owl Consortium). 1993. Burrowing Owl Survey Protocol and Mitigation Guidelines. Alviso, CA. 13 pp.
- CDFG (California Department of Fish and Game). 2012. Staff report on burrowing owl mitigation. CDFG, Sacramento, California.
- \_\_\_\_\_. 2011. Special Animals List. January.
- CNDDB (California Natural Diversity Database). 2011. Rarefind Version 3.1.1. California Department of Fish and Game. Biogeographic Data Branch. Version Date September 03, 2011.
- Cypher, B. L. 2003. Foxes. Pages 511-546 in G. A. Feldhamer, B. C. Thompson, and J. A. Chapman (eds.) Wild Mammals of North America: Biology, Management, and Conservation, 2<sup>nd</sup> ed. Johns Hopkins University Press, Baltimore, MD.
- Fesnock, A. 2012. Personal communication between Scott White of Aspen Environmental Group and Amy Fesnock of BLM.
- Ironwood (Ironwood Consulting Inc). 2010. Biological Resources Technical Report, Desert Sunlight Solar Farm Project, BLM Case File Number CACA-48649, Riverside County, California. Prepared for Desert Sunlight Holdings, LLC. July 20.
- Jennings, M. R., and M. P. Hayes. 1994. Amphibian and reptile species of special concern in California. California Department of Fish and Game, Sacramento.
- LaPre, L. F. 2012. Personal communication between Scott White of Aspen Environmental Group and Larry LaPre of BLM. May 30.
- Murphy, R. W., K. H. Berry, T. Edwards, A. E. Leviton, A. Lathrop, and J. D. Riedle. 2011. The dazed and confused identity of Agassiz's land tortoise, *Gopherus agassizii* (Testudines,

- Testudinidae) with the description of a new species, and its consequences for conservation. ZooKeys 113: 39–71, doi: 10.3897/ZooKeys.113.1353. <a href="http://www.pensoft.net/journals/zookeys/article/1353/the-dazed-and-confused-identity-of-agassiz">http://www.pensoft.net/journals/zookeys/article/1353/the-dazed-and-confused-identity-of-agassiz</a> (accessed 27 Sep 2011).
- Spencer, W. D., P. Beier, K. Penrod, K. Winters, C. Paulman, H. Rustigian-Romsos, J. Strittholt,
   M. Parisi, and A. Pettler. 2010. California Essential Habitat Connectivity Project: A
   Strategy for Conserving a Connected California. Prepared for California Department of
   Transportation, California Department of Fish and Game, and Federal Highways
   Administration.
- Stebbins, R. 2003. A field guide to western reptiles and amphibians, 3rd ed. Houghton-Mifflin Co., Boston. 533 pp.
- Tull, J. C., and P. R. Krausman. 2001. Use of a wildlife corridor by desert mule deer. Southwestern Naturalist 46:81-86.
- USFWS (United States Fish and Wildlife Service). 2011a. Revised Recovery Plan for the Mojave Population of the Desert Tortoise (*Gopherus agassizii*). U.S. Fish and Wildlife Service, Region 8, Pacific Southwest Region, Sacramento, California. May 6.
  \_\_\_\_\_\_. 2011b. Biological Opinion on the Desert Sunlight Solar Farm Project, Riverside County, California (CACA 48649). Carlsbad Fish and Wildlife Office, Carlsbad, California. July.
  \_\_\_\_\_\_. 2010a. Preparing for Any Action That May Occur within the Range of the Mojave Desert Tortoise (*Gopherus agassizii*). 2010 Field Season.
  \_\_\_\_\_\_. 2010b. Endangered and threatened wildlife and plants; review of native species that are candidates or proposed for listing as endangered or threatened; annual notice of findings on resubmitted petitions; annual description of progress on listing actions; proposed rule. Federal Register 75:69222-69294. (10 Nov).
  \_\_\_\_\_. 2009. Eagle permits; take necessary to protect interests in particular localities. Federal
- (5 Jun).

  Western et al. (Western Area Power Administration, California Energy Commission, and Bureau

\_\_\_\_. 2007. Protection of eagles; definition of "disturb." Federal Register 72:31132-31140

of Land Management). 2010. Draft Environmental Impact Statement/Staff Assessment for the Solar Reserve LLC Rice Solar Energy Project, Riverside County, California (DOE/EIS-0439). October.

# **SECTION 3.5 – CLIMATE CHANGE**

Register 74:46836-46879 (11 Sep).

- California Natural Resources Agency. 2009. California Climate Adaptation Strategy: A Report to the Governor of the State of California in Response to Executive Order S-13-2008. <a href="http://resources.ca.gov/climate\_adaptation/docs/Statewide\_Adaptation\_Strategy.pdf">http://resources.ca.gov/climate\_adaptation/docs/Statewide\_Adaptation\_Strategy.pdf</a>
- CARB (California Air Resources Board). 2010a. 1990-2004 inventory by IPCC category and 2000-2008 inventory by IPCC category. <a href="http://arb.ca.gov/cc/inventory/data/data.htm">http://arb.ca.gov/cc/inventory/data/data.htm</a>. Accessed September 2011.
- \_\_\_\_\_\_. 2010b. Regulation for the Mandatory Reporting of Greenhouse Gas Emissions. <a href="http://www.arb.ca.gov/regact/2010/ghg2010/ghgisor.pdf">http://www.arb.ca.gov/regact/2010/ghg2010/ghgisor.pdf</a>. Accessed September 2011.

- 2008. Climate Change Scoping Plan: December 2008. <a href="http://www.arb.ca.gov/cc/scopingplan/document/scopingplandocument.htm">http://www.arb.ca.gov/cc/scopingplandocument.htm</a>. September 2011.
   2007. California 1990 Greenhouse Gas Emissions Level and 2020 Emissions Limit: Staff Report. <a href="http://www.arb.ca.gov/cc/inventory/pubs/reports/staff">http://www.arb.ca.gov/cc/inventory/pubs/reports/staff</a> report 1990 level. pdf. Released on November 16, 2007.
- CAT (Climate Action Team). 2006. Climate Action Team Report to Governor Schwarzenegger and the Legislature. March 2006. <a href="http://www.climatechange.ca.gov/publications/cat/2006-04-03">http://www.climatechange.ca.gov/publications/cat/2006-04-03</a> FINAL CAT REPORT.PDF. Accessed September 2011.
- CPUC (California Public Utilities Commission). 2011. Large IOU RPS Procurement Data 2003-2010. March 2006. <a href="http://www.cpuc.ca.gov/NR/rdonlyres/B5AF672B-ABB6-4B0F-8F52-AF78D4701677/0/CaliforniaRPSProcurementSummary20032010.xls">http://www.cpuc.ca.gov/NR/rdonlyres/B5AF672B-ABB6-4B0F-8F52-AF78D4701677/0/CaliforniaRPSProcurementSummary20032010.xls</a>. Accessed September 2011.
- IPCC (Intergovernmental Panel on Climate Change). 2007. Climate Change 2007: Technical Summary of the Working Group I Report. <a href="http://www.ipcc.ch/pdf/assessment-report/ar4/wg1/ar4-wg1-ts.pdf">http://www.ipcc.ch/pdf/assessment-report/ar4/wg1/ar4-wg1-ts.pdf</a>. Accessed September 2011.
- \_\_\_\_\_\_. 2001. Climate Change 2001 Synthesis Report: Summary for Policymakers. <a href="http://www.ipcc.ch/pdf/climate-changes-2001/synthesis-spm/synthesis-spm-en.pdf">http://www.ipcc.ch/pdf/climate-changes-2001/synthesis-spm/synthesis-spm-en.pdf</a>. Accessed September 2011.
- McAuliffe, Joseph R. 2011. Desert Soils. <a href="http://www.desertmuseum.org/books/nhsd\_desert\_soils.php">http://www.desertmuseum.org/books/nhsd\_desert\_soils.php</a>. Accessed September 2011.
- NOAA (National Oceanic and Atmospheric Administration). 2010. State of the Climate in 2009. The preliminary globally averaged atmospheric. <a href="http://www.aoml.noaa.gov/hrd/Landsea/bams-91-7-stateoftheclimate.pdf">http://www.aoml.noaa.gov/hrd/Landsea/bams-91-7-stateoftheclimate.pdf</a> . Accessed September 2011.
- Oak Ridge National Laboratory. 1998a. An Inventory of Data for Reconstructing "Natural Steady-State" Carbon Storage in Terrestrial Ecosystems. <a href="http://www.esd.ornl.gov/projects/qen/carbon1.html">http://www.esd.ornl.gov/projects/qen/carbon1.html</a>. Accessed September 2011.
- \_\_\_\_\_. 1998b. Terrestrial Ecosystem Responses to Global Change: A Research Strategy. ORNL/TM-1998/27. <a href="http://www.ornl.gov/~webworks/cpr/rpt/1001.pdf">http://www.ornl.gov/~webworks/cpr/rpt/1001.pdf</a>. Accessed September 2011.
- Stone, Richard. 2008. Have Desert Researchers Discovered A Hidden Loop in the Carbon Cycle? Science 320(5882): 1409-1410.
- United States Climate Change Science Program. 2007. The First State of the Carbon Cycle Report (SOCCR): The North American Carbon Budget and Implications for the Global Carbon Cycle. Synthesis and Assessment Product 2.2 <a href="http://www.climatescience.gov/Library/sap/sap/2-2/final-report/sap2-2-final-all.pdf">http://www.climatescience.gov/Library/sap/sap/2-2/final-report/sap2-2-final-all.pdf</a>. Accessed September 2011.
- USEPA (United States Environmental Protection Agency). 2010. Inventory of U.S. Greenhouse Gas Emissions and Sinks: 1990–2009. <a href="http://www.epa.gov/climatechange/emissions/downloads11/US-GHG-Inventory-2011-Executive-Summary.pdf">http://www.epa.gov/climatechange/emissions/downloads11/US-GHG-Inventory-2011-Executive-Summary.pdf</a>. Accessed September 2011.

- \_\_\_\_\_\_. 2009. Mandatory Reporting of Greenhouse Gases: Final Rule. Federal Register 74(209): 56260-56519, October 30, 2009. <a href="http://www.epa.gov/climatechange/emissions/ghgrulemaking.html">http://www.epa.gov/climatechange/emissions/ghgrulemaking.html</a>. Accessed September 2011.
- WC (Weather Channel). 2011. Monthly Average for Twentynine Palms, CA. <a href="http://www.weather.com/weather/wxclimatology/monthly/graph/USCA1173?role="http://www.weather.com/weather/wxclimatology/monthly/graph/USCA1173?role="http://www.september.2011">http://www.weather.com/weather/wxclimatology/monthly/graph/USCA1173?role=</a>. Accessed September 2011.
- Wohlfahrt, Georg, et al. 2008. Large Annual Net Ecosystem CO2 Uptake at a Mojave Desert Ecosystem. EGU 2008, April 15, 2008, Vienna.

#### SECTION 3.6 – CULTURAL RESOURCES

- Allen, Rebecca, Matt Bischoff, and R. Scott Baxter. 2010. Field Manual for Documenting the Desert Training Center and California-Arizona Maneuver Area. Prepared for the California Energy Commission. Revised December 2011.
- Akyüz, Linda. 2012. BLM Class III Cultural Resources Inventory for the Desert Harvest Solar Farm Project and Three Gen-Tie Alternatives Desert Center Vicinity, Riverside County, California. Prepared for the Bureau of Land Management, Palm Springs Field Office and enXco. Chambers Group, Inc. January 12, 2012.
- Auck, Jessica. 2009. DRAFT- A Class I Inventory of Three Parcels Approximately 4,180 Acres in the Chuckwalla Valley, Riverside County, California. Prepared for enXco Development Corporation. Chambers Group Inc. January 2009.
- Baxter, R. Scott, Rebecca Allen, and Matt Bischoff. 2010b. DRAFT- Field Manual for Documenting the Desert Training Center and California-Arizona Maneuver Area Cultural Landscape. Prepared for the California Energy Commission. November 1, 2010.
- Bean, Lowell John. 1978. "Cahuilla," in Handbook of North American Indians, vol. 8, pp. 575–587, W. C. Sturtevant, ed. Washington, D. C.: Smithsonian Institution.
- Bean, Lowell John and Toenjes, James. 2010. Native American Ethnographic Context. Draft Section for the Chuckwalla Valley Prehistoric Trails Network Cultural Landscape: Historic Context, Research Questions, and Resource Evaluation Criteria. ASM Affiliates, Inc. Submitted to The Aspen Energy Group. Copies available from ASM Affiliates, Inc. California.
- Bee, R. L. 1983. "Quechan," in Handbook of North American Indians, vol. 10, pp. 86–98, A. Ortiz, ed. Washington, D.C.: Smithsonian Institution.
- Bischoff, Matt. 2000. The Desert Training Center/California-Arizona Maneuver Area, 1942-1944 Historical and Archaeological Contexts. Statistical Research, Inc., Tucson, Arizona.
- Bischoff, Matt, Scott Baxter, and Rebecca Allen. 2010. DRAFT- Documenting the Desert Training Center and California-Arizona Maneuver Area Cultural Landscape. Prepared for the California Energy Commission. November 1, 2010.
- <u>Chandler, Evelyn N. 2012 Cultural Resources Inventory of a 38-Acre Portion of the Desert</u>

  <u>Sunlight Solar Farm Alternative A-1 Generation Interconnection Line (Preferred), Desert Center Vicinity, Riverside County, California. Prepared for BLM Palm Springs Field Office. September 21, 2012. ECORP, Redlands</u>

- Chandler, Evelyn, Robert Cunningham, Elizabeth Denniston, Jennifer Howard, Melanie Knypstra, and Stephen Pappas. 2010. Class III Cultural Resources Inventory of the Desert Sunlight Solar Farm Project:Desert Center Vicinity, Riverside County, California, Final Draft. Submitted to: U.S. Department of the Interior, Bureau of Land Management. Renewable Energy Coordinating Office, Palm Springs, CA. Submitted by ECORP Consulting, Inc., Redlands, CA.
- Chandler, Evelyn, Robert Cunningham, Elizabeth Denniston, Cary Cotterman, William Sharp, and Roger Mason. 2011. Cultural Resources Evaluation of 57 Resources for the Desert Sunlight Solar Farm Project Desert Center Vicinity, Riverside County, California. ECORP, Redlands.Crabtree, Robert. 1981. Chapter III- Archaeology. pp. 25 to 54. From A Cultural Resources Overview of the Colorado Desert Planning Units by Von Till Warren, E., R. H. Crabtree, C. N. Warren, M. Knack, and R. McCarty. BLM Cultural Resources Publication, Bureau of Land Management, California.
- Goldberg, Susan and Dennis McDougall. 2012. Third Party Review of Archaeological and Built Environment Inventory and Reports by Chambers Group for Desert Harvest Solar Farm Project, Desert Center Vicinity, Riverside County, California. Prepared for Bureau of Land Management, Palm Springs Field Office. Applied Earthworks, Inc. January 21, 2012.
- Gruen, J. 1998. Colorado River Aqueduct Recording Project. Groucho Publications.
- Harwell, H. O. and Kelly, M. C. S. 1983. "Maricopa," in Handbook of North American Indians, vol. 10, pp. 71–85, A. Ortiz, ed. Washington, D.C.: Smithsonian Institution.
- Jennings, C. 1967. Geologic Map of California- Salton Sea Sheet. Published by California Division of Mines and Geology. <a href="mailto:ftp://ftp.consrv.ca.gov/pub/dmg/pubs/gam/GAM\_013\_Salton\_Sea/GAM\_013\_Map\_1967.pdf">ftp://ftp.consrv.ca.gov/pub/dmg/pubs/gam/GAM\_013\_Salton\_Sea/GAM\_013\_Map\_1967.pdf</a>.
- Jones, T. L. and K. A. Klar (general editors). 2007. California Prehistory: Colonization, Culture, and Complexity. Altamira Press: Lanham, Maryland.
- <u>Kalish, John R. 2012. BLM letter to the SHPO. Final findings regarding the Desert Harvest Solar Farm Project. September 7, 2012</u>
- Kroeber, A. L. 1925. Handbook of the Indians of California, Bulletin 78. Washington, D. C., Bureau of American Ethnology, 1925; also, New York: Dover Publications.
- Laylander, Don and Jerry Schaefer. 2010. Chuckwalla Valley Prehistoric Trails Network Cultural Landscape: Historic Context, Research Questions, and Resource Evaluation Criteria (DRAFT). Contributions by L. J. Bean and J. Toenjes. Prepared for the California Energy Commission.
- Moratto, Michael J. 1984. California Archaeology. Academic Press, Orlando, Florida.
- Rondeau, Michael F., Jim Cassidy, and Terry L. Jones. 2007. Colonization Technologies: Fluted Projectile Points and the San Clemente Island Woodworking/Microblade Complex. In California Prehistory: Colonization, Culture, and Complexity, edited by Terry L. Jones and Kathryn A. Klar, pp. 63-70. Altamira Press, Lanham, Maryland.
- Stewart, Kenneth M. 1983a. Yumans: Introduction. In Handbook of North American Indians, Vol. 10, California, edited by Alfonso Ortiz, pp. 1-3. William C. Sturtevant, general editor. Smithsonian Institution, Washington, DC.

- \_\_\_\_\_. 1983b. Mojave. In Handbook of North American Indians, Vol. 10, Southwest. Edited by Alfonso Ortiz, pp. 55-70. William C. Sturtevant, general editor. Smithsonian Institution, Washington, DC.
- Sutton, Mark Q., Mark E. Basgall, Jill K. Gardner, and Mark W. Allen. 2007. Advances in Understanding Mojave Desert Prehistory. In California Prehistory: Colonization, Culture, and Complexity, edited by Terry L. Jones and Kathryn A. Klar, pp. 229-245. Altamira Press, Lanham, Maryland.
- Taylor, T. T. 2005. Draft Historic Context Statement: the Southern California Transmission/Distribution Line Systems within the Angeles National Forest. Report on File at Southern California Edison.
- U.S. Strike Command. n.d. Desert Strike: May 17th 30th 1964, Joint Task Force Mojave and Joint Task Force Phoenix. Gallegos, Dennis (editor). 1980. Cultural Resources Inventory of the Central Mojave and Colorado Desert Regions, California. Prepared by WESTEC Services for the U.S. Department of Interior, Bureau of Land Management, San Diego, California.
- Von Till Warren, Elizabeth. 1981. Chapter V- History. pp. 83 to 105. From A Cultural Resources
  Overview of the Colorado Desert Planning Units by Von Till Warren, E., R. H. Crabtree,
  C. N. Warren, M. Knack, and R. McCarty. BLM Cultural Resources Publication, Bureau
  of Land Management, California, 1981.

## SECTION 3.7 – PALEONTOLOGICAL RESOURCES

- Aron, G. and J. Kelly. 2011. Confidential Paleontological Survey Report: Desert Sunlight Solar Farm Project. Prepared by First Solar, Inc., Oakland, California; ECORP Consulting, Inc., Redlands Calif.; and Paleo Solutions, Costa Mesa, Calif.
- Reynolds, R. E. 2012. "Red Bluff paleosol" Message to Mark Roeder. 9 June 2012. Email \_\_\_\_\_\_. 2011. Personal communication with Mark Roeder. October 19th, 2011. Phone.
- Roeder, M. A. 2011. Records Search and Potential Fossil Yield Classification, Desert Harvest
  Solar Project and Gen-Tie Line, Desert Center, Riverside County, California. Prepared by
  Chambers Group, Inc., Redlands, Calif., for the Bureau of Land Management, Palm
  Springs Field Office and enXco Development Corporation, San Ramon, California.
- Roeder, M.A. 2012a. DRAFT- A BLM Paleontological Resources Assessment. Desert Harvest
  Solar Project and Gen-Tie Line, Desert Center, Riverside County, California. Prepared by
  Chambers Group, Inc., Redlands, Calif., for the Bureau of Land management, Palm
  Springs Field Office and Enxco Development Corporation. January 2012.
- Roeder, M.A. 2012b. FINAL- A BLM Paleontological Resources Assessment. Desert Harvest
  Solar Project and Gen-Tie Line, Desert Center, Riverside County, California. Prepared by
  Chambers Group, Inc., Redlands, Calif., for the Bureau of Land management, Palm
  Springs Field Office and Enxco Development Corporation. September 2012
- Stewart, J. D., M. Williams, M. Hakel, and S. Musick. 2012. Was it washed in? New evidence for the genesis of Pleistocene fossil vertebrate remains in the Mojave Desert of south California in R. E. Reynolds, editor, the 2012 Desert Studies Symposium, Searching for the Pliocene: Southern Exposures. Desert Symposium Field Guide and Proceedings,

<u>California State University, Desert Studies Consortium and LSA Associates, Inc. p, 140-143.</u>

**None** 

#### SECTION 3.8 – FIRE AND FUELS MANAGEMENT

- CAL FIRE (California Department of Forestry and Fire Protection). 2010. Map: Fire Perimeters. <a href="http://frap.cdf.ca.gov/projects/fire\_data/fire\_perimeters/">http://frap.cdf.ca.gov/projects/fire\_data/fire\_perimeters/</a>. Accessed October 18, 2011.
- \_\_\_\_\_\_. 2006. Map: Fire Hazard Severity Zoning DRAFT, 12-2006, Riverside County East. <a href="http://frap.fire.ca.gov/projects/hazard/fhz.html">http://frap.fire.ca.gov/projects/hazard/fhz.html</a>. Accessed October 18, 2011.
- California Board of Forestry and Fire Protection. 2010. 2010 Strategic Fire Plan for California. <a href="http://cdfdata.fire.ca.gov/pub/fireplan/fpupload/fpppdf668.pdf">http://cdfdata.fire.ca.gov/pub/fireplan/fpupload/fpppdf668.pdf</a>. Accessed October 18, 2011.
- NERC (North American Electric Reliability Corporation). 2011. "North American Electric Reliability Corporation Website: About NERC." <a href="http://www.nerc.com/page.php?cid=1">http://www.nerc.com/page.php?cid=1</a>. Accessed October 18, 2011.
- \_\_\_\_\_. 2006. Transmission Vegetation Management Program. Standard FAC-003-1.
- Riverside County Fire Department. 2011. "Fire Stations." <a href="http://www.rvcfire.org/opencms/facilities/FireStations/">http://www.rvcfire.org/opencms/facilities/FireStations/</a>. Accessed October 18, 2011.
- Riverside County. 2003. County of Riverside General Plan and Desert Center Area Plan. October 2003.

#### SECTION 3.9 – SOILS AND GEOLOGY

- BLM (U.S. Department of the Interior, Bureau of Land Management). 2011. Desert Sunlight Solar Farm Project California Desert Conservation Area Plan Amendment and Final Environmental Impact Statement. Palm Springs—South Coast Field Office. April. Section 3.8.
- Branum, D., S. Harmsen, E. Kalkan, M. Petersen and C. Wills. 2008. "Earthquake Shaking Potential for California: 2008." California Geological Society. <a href="http://www.consrv.ca.gov/cgs/information/publications/ms/Documents/MS48">http://www.consrv.ca.gov/cgs/information/publications/ms/Documents/MS48</a> revised.pdf. Accessed October 18, 2011.
- Hart, E. W. 1997. Fault-Rupture Hazard Zones in California: California Division of Mines and Geology Special Publication 42. <a href="http://cluster3.lib.berkeley.edu/EART/UCONLY/CDMG/north/sp42.pdf">http://cluster3.lib.berkeley.edu/EART/UCONLY/CDMG/north/sp42.pdf</a>. Accessed October 18, 2011.
- McAuliffe, Joseph R. 2011. Desert Soils. <a href="http://www.desertmuseum.org/books/nhsd\_desert\_soils.php">http://www.desertmuseum.org/books/nhsd\_desert\_soils.php</a>. Accessed September 2011.
- Riverside County. 2003. County of Riverside General Plan and Desert Center Area Plan. October 2003.
- USGS (United States Geological Survey). 2011. "Quaternary Faults in Google Earth." <a href="http://earthquake.usgs.gov/hazards/qfaults/google.php">http://earthquake.usgs.gov/hazards/qfaults/google.php</a>. Accessed October 18, 2011.

- \_\_\_\_\_. 2005. "California Geologic Map Data." <a href="http://tin.er.usgs.gov/geology/state/state.php?">http://tin.er.usgs.gov/geology/state/state.php?</a> state=CA. Accessed October 18, 2011.
- Working Group on California Earthquake Probabilities. 2008. The Uniform California Earthquake Rupture Forecast, Version 2 [UCERF 2]: U.S. Geological Survey Open-File Report 2007-1437 and California Geological Survey Special Report 203, 104 p.

### SECTION 3.10 – ENERGY AND MINERAL RESOURCES

- BLM (U.S. Department of the Interior, Bureau of Land Management). 2011a. BLM: California: What We Do: Energy: Geothermal. <a href="http://www.blm.gov/ca/st/en/prog/energy/geothermal.html">http://www.blm.gov/ca/st/en/prog/energy/geothermal.html</a>. Accessed October 11, 2011.
- \_\_\_\_\_\_. 2011b. Renewable Energy and the BLM: Wind. <a href="http://www.blm.gov/pgdata/etc/medialib/blm/wo/MINERALS\_REALTY\_AND\_RESOURCE\_PROTECTION\_/energy.Par.82982.File.dat/09factsheet\_Wind.pdf">http://www.blm.gov/pgdata/etc/medialib/blm/wo/MINERALS\_REALTY\_AND\_RESOURCE\_PROTECTION\_/energy.Par.82982.File.dat/09factsheet\_Wind.pdf</a>. Accessed October 10, 2011.
- \_\_\_\_\_\_. 2011c. BLM Fact Sheet Renewable Energy and the BLM: Solar. <a href="http://www.blm.gov/pgdata/etc/medialib/blm/wo/MINERALS\_REALTY\_AND\_RESOURCE\_PROTECTION\_/energy/solar\_and\_wind.Par.56734.File.dat/10factsheet\_Solar\_120810.pdf">http://www.blm.gov/pgdata/etc/medialib/blm/wo/MINERALS\_REALTY\_AND\_RESOURCE\_PROTECTION\_/energy/solar\_and\_wind.Par.56734.File.dat/10factsheet\_Solar\_120810.pdf</a>. Accessed October 10, 2011.
- \_\_\_\_\_\_. 2011d. Mining Claims and Sites on Federal Lands. <a href="http://www.blm.gov/pgdata/etc/medialib/blm/wo/MINERALS\_REALTY\_AND\_RESOURCE\_PROTECTION\_/energy.Par.28664.File.dat/MiningClaims.pdf">http://www.blm.gov/pgdata/etc/medialib/blm/wo/MINERALS\_REALTY\_AND\_RESOURCE\_PROTECTION\_/energy.Par.28664.File.dat/MiningClaims.pdf</a>. Accessed October 11, 2011.
- \_\_\_\_\_\_. 2005. Final Programmatic Environmental Impact Statement on Wind Energy Development on BLM-Administered Lands in the Western United States. Volume 1, Chapter 4. <a href="http://www.windeis.anl.gov/documents/fpeis/maintext/Vol1/Vol1Ch4.pdf">http://www.windeis.anl.gov/documents/fpeis/maintext/Vol1/Vol1Ch4.pdf</a>. Accessed October 10, 2011.
- DOC (California Department of Conservation). 2001. Oil, Gas, and Geothermal Fields in California 2001. <a href="mailto:ftp://ftp.consrv.ca.gov/pub/oil/maps/Map\_S-1.pdf">ftp://ftp.consrv.ca.gov/pub/oil/maps/Map\_S-1.pdf</a>. Accessed October 10, 2011.
- \_\_\_\_\_. 2000. California Surface Mining and Reclamation Policies and Procedures, Guidelines for Classification and Designation of Mineral Lands. <a href="http://www.conservation.ca.gov/smgb/Guidelines/Documents/ClassDesig.pdf">http://www.conservation.ca.gov/smgb/Guidelines/Documents/ClassDesig.pdf</a>. Accessed October 4, 2011.
- MRDS (Mineral Resources Data System). 2011. Mineral Resources Online Spatial Data: conterminous US. <a href="http://tin.er.usgs.gov/mrds/">http://tin.er.usgs.gov/mrds/</a>. Accessed October 10, 2011.
- RCIP (Riverside County Integrated Project). 2008. Chapter 5: Multipurpose Open Space Element. Figure OS-5, Mineral Resources. <a href="http://www.tlma.co.riverside.ca.us/genplan/general\_plan\_2008/general\_plan/Chapter\_5\_Multipurpose\_Open\_Space\_Element\_2008.pdf">http://www.tlma.co.riverside.ca.us/genplan/general\_plan\_2008/general\_plan/Chapter\_5\_Multipurpose\_Open\_Space\_Element\_2008.pdf</a>. Accessed October 4, 2011.

#### SECTION 3.11 – LANDS AND REALTY

BLM (U.S. Department of the Interior, Bureau of Land Management). 2011. Desert Sunlight Solar Farm Project California Desert Conservation Area Plan Amendment and Final Environmental Impact Statement. Palm Springs—South Coast Field Office. April.

- California Department of Conservation, Division of Land Resource Protection. 2006. Riverside County Williamson Act Lands 2007. <a href="ftp://ftp.conservation.ca.gov/pub/Dlrp/WA/Map%20">ftp://ftp.conservation.ca.gov/pub/Dlrp/WA/Map%20</a> and%20PDF/Riverside/RiversideWA\_07\_08.pdf. Accessed October 19, 2011.
- CEC (California Energy Commission) and BLM (U.S. Department of the Interior, Bureau of Land Management). 2010. Staff Assessment and Draft Environmental Impact Statement, Palen Solar Power Project. March 2010.
- Office of Energy Efficiency and Renewable Energy and Bureau of Land Management. 2010. Solar Energy Development Programmatic Environmental Impact Statement (PEIS). <a href="http://solareis.anl.gov/maps/alternatives/index.cfm">http://solareis.anl.gov/maps/alternatives/index.cfm</a>. Accessed October 19, 2011.
- Riverside County. 2003. County of Riverside General Plan and Desert Center Area Plan. October 2003.

## **SECTION 3.12 – NOISE AND VIBRATION**

- <u>Caltrans (California Department of Transportation). 2002. Transportation Related Earthborne Vibrations. Technical Advisory TAV-02-01-R9601. February 20. Internet Web site: www.dot.ca.gov/hq/env/noise/pub/TRANSPORTATION\_RELATED\_EARTHBORNE\_V IBRATIONS.pdf. Accessed on September 26, 2011.</u>
- . 2004. Transportation- and Construction-Induced Ground Vibration Guidance Manual.

  Prepared by Jones & Stokes. Sacramento, CA. Interned Web site:

  www.dot.ca.gov/hq/env/noise/pub/vibrationmanFINAL.pdf. Accessed September 26, 2011.
- OPR (California Governor's Office of Planning and Research). 2003. Guidelines for the

  Preparation and Content of the Noise Element of the General Plan. Appendix C in State of
  California General Plan Guidelines. Governor's Office of Planning and Research.

  Sacramento, CA. Internet Web site:
  www.opr.ca.gov/planning/publications/General\_Plan\_Guidelines\_2003.pdf. Accessed
  September 26, 2011.
- NPS (National Park Service), U.S. Department of the Interior. 2006. "Management Policies 2006: The Guide to Managing the National Park System". <a href="http://www.nps.gov/policy/mp/policies.html">http://www.nps.gov/policy/mp/policies.html</a>. Accessed July 23, 2012.
- Riverside County. 2003. County of Riverside General Plan, Chapter 7: Noise Element. October 2003. Internet Web site:

  www.tlma.co.riverside.ca.us/genplan/content/gp/chapter07.html. Accessed September 26, 2011.
- USEPA (United States Environmental Protection Agency). 1974. Information on Levels of
  Environmental Noise Requisite to Protect Public Health and Welfare with an Adequate
  Margin of Safety. (EPA 550/9-74-004.) U.S. Government Printing Office. Washington,
  DC. Internet Web site: http://www.nonoise.org/library/levels74/levels74.htm. Accessed
  September 26, 2011.

## SECTION 3.13 - PUBLIC HEALTH AND SAFETY

BLM (U.S. Department of the Interior, Bureau of Land Management). 2011. Desert Sunlight Solar Farm Project California Desert Conservation Area Plan Amendment and Final

- Environmental Impact Statement. April. Section 3.11 Public Health and Safety and Appendix J. Phase I Environmental Site Assessment Report.
- CCPUC California Public Utilities Commission). 2006. Southern California Edison's Devers—Palo Verde 500 kV No. 2 Project. Application Number A.05-04-015, Final Environmental Impact Report/Environmental Impact Statement. California SCH #2005101104. http://www.cpuc.ca.gov/environment/info/aspen/dpv2/toc-feir.htm
- Illinois Institute of Technology Research Institute. 1979. The Effects of 60 Hz Electrical and Magnetic Fields on Implanted Cardiac Pacemakers, EPRI Report EA-1174.3.
- Riverside County Redevelopment Agency. 2009. First Amendment to the Disposition and Development Agreement, Desert Center Airport, Promissory Note and Deed of Trust Between Redevelopment Agency and Chuckwalla Valley Associates, LLC. September 24, 2009. <a href="http://www.clerkoftheboard.co.riverside.ca.us/agendas/2009/11\_03\_2009/04.02.pdf">http://www.clerkoftheboard.co.riverside.ca.us/agendas/2009/11\_03\_2009/04.02.pdf</a>
- Riverside County. 2003. County of Riverside General Plan and Desert Center Area Plan. October 2003. <a href="http://www.rctlma.org/genplan/general\_plan\_2008/area\_plan\_vol\_2/">http://www.rctlma.org/genplan/general\_plan\_2008/area\_plan\_vol\_2/</a>
  <a href="Desert\_Center\_Area\_Plan\_2008.pdf">Desert\_Center\_Area\_Plan\_2008.pdf</a>. Accessed September 2011.
- United States Department of Energy. 2006. Memorandum-Need to Consider Intentionally Destructive Acts in NEPA Documents. Office of NEPA Policy and Compliance. December 1, 2006. <a href="http://energy.gov/sites/prod/files/nepapub/nepa\_documents/RedDont/G-DOE-intentdestructacts.pdf">http://energy.gov/sites/prod/files/nepapub/nepa\_documents/RedDont/G-DOE-intentdestructacts.pdf</a>
- University of Rochester. 1985. Evaluations of the Effects of Electrical Fields on Implanted Cardiac Pacemakers. EPRI Report EA-3917.
- WHO (World Health Organization). 2011. Typical exposure levels at home and in the environment. <a href="http://www.who.int/peh-emf/about/WhatisEMF/en/index3.html">http://www.who.int/peh-emf/about/WhatisEMF/en/index3.html</a>. Accessed September 2011.

## **SECTION 3.14 – RECREATION**

Public Affairs, Washington, D.C.

- BLM (U.S. Department of the Interior, Bureau of Land Management). 2011. Desert Sunlight Solar Farm Project California Desert Conservation Area Plan Amendment and Final Environmental Impact Statement. Palm Springs—South Coast Field Office. April.
   \_\_\_\_\_\_. 2001. U.S. Department of the Interior, Bureau of Land Management and Office of the Solicitor (editors). The Federal Land Policy and Management Act, as amended. Office of
- \_\_\_\_\_. 1980. California Desert Conservation Area Plan 1980, as amended March 1999.
- Jette, C., A. Blotkamp, Y. Le, S. J. Hollenhorst. 2011. Joshua Tree National Park: Winter 2010. National Park Service, Fort Collins, Colorado.
- Riverside County. 2003. County of Riverside General Plan and Desert Center Area Plan. October 2003.

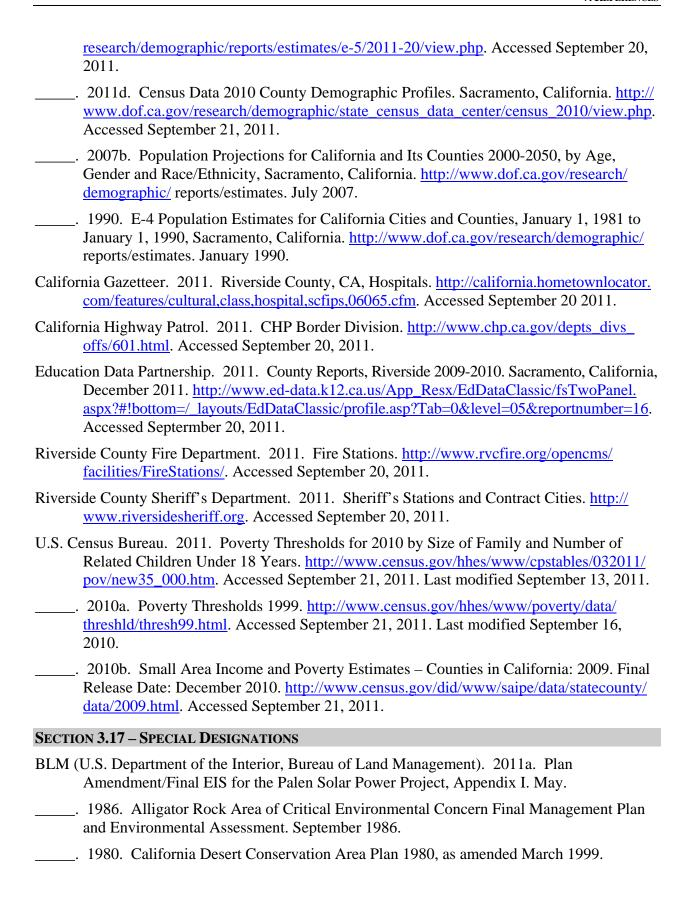
### SECTION 3.15 – SOCIAL AND ECONOMIC SETTING

- BEA (Bureau of Economic Analysis). 2011. CA25N Total Full-time and Part-time Employment by NAICS Industry. <a href="http://www.bea.gov/iTable/iTable.cfm?reqid=70&step=1&isuri=1&acrdn=5">http://www.bea.gov/iTable/iTable.cfm?reqid=70&step=1&isuri=1&acrdn=5</a>. Accessed October 19, 2011.
- Berkman, Leslie. 2011. "Riverside County: More study of solar fee ordered." June 28. Riverside Press Enterprise. <a href="http://www.pe.com/business/business-headlines/20110629-riverside-county-more-study-of-solar-fee-ordered.ece">http://www.pe.com/business/business-headlines/20110629-riverside-county-more-study-of-solar-fee-ordered.ece</a>. Accessed October 19, 2011.
- BLM (U.S. Department of the Interior, Bureau of Land Management). 2011. Desert Sunlight Solar Farm Project California Desert Conservation Area Plan Amendment and Final Environmental Impact Statement. Palm Springs—South Coast Field Office. April.
- BLM and CEC (Bureau of Land Management and California Energy Commission). 2009. Draft Environmental Impact Statement and Draft California Desert Conservation Area Plan Amendment, Ivanpah Solar Electric Generating System, Application for Certification (07-AFC-5), San Bernardino County. October 2009.
- BLS (Bureau of Labor Statistics). 2011a. Labor force data by county, not seasonally adjusted, June 2010 to July 2011(p). <a href="http://www.bls.gov/lau/#tables">http://www.bls.gov/lau/#tables</a>. Accessed September 20, 2011.
- \_\_\_\_\_\_. 2011b. Local Area Unemployment Statistics, California. 2010 to 2011. <a href="http://www.bls.gov/lau/">http://www.bls.gov/lau/</a>. Accessed September 20, 2011.
- CADOF (California Department of Finance). 2011a. E-4 Population Estimates for Cities, Counties and the State, 2000–2010, with 2010 Benchmark. Sacramento, California. <a href="http://www.dof.ca.gov/research/demographic/reports/estimates/e-4/2001-10/view.php">http://www.dof.ca.gov/research/demographic/reports/estimates/e-4/2001-10/view.php</a>. Accessed September 20, 2011.
- \_\_\_\_\_. 2011b. E-2 California County Population Estimates and Components of Change by Year, July 1, 2000-2010. Sacramento, California. <a href="http://www.dof.ca.gov/research/demographic/reports/estimates/e-2/2000-10/view.php">http://www.dof.ca.gov/research/demographic/reports/estimates/e-2/2000-10/view.php</a>. Accessed September 20, 2011.
- \_\_\_\_\_\_. 2011c. E-5 Population and Housing Estimates for Cities, Counties, and the State, 2010-2011, with 2010 Benchmark. Sacramento, California. <a href="http://www.dof.ca.gov/research/demographic/reports/estimates/e-5/2011-20/view.php">http://www.dof.ca.gov/research/demographic/reports/estimates/e-5/2011-20/view.php</a>. Accessed September 20, 2011.
- \_\_\_\_\_\_. 2011d. Census Data 2010 County Demographic Profiles. Sacramento, California. <a href="http://www.dof.ca.gov/research/demographic/state\_census\_data\_center/census\_2010/view.php">http://www.dof.ca.gov/research/demographic/state\_census\_data\_center/census\_2010/view.php</a>. Accessed September 21, 2011.
- \_\_\_\_\_\_. 2007. Population Projections by Race / Ethnicity, Gender and Age for California and Its Counties 2000–2050, Sacramento, California. <a href="http://www.dof.ca.gov/research/demographic/reports/projections/p-3/">http://www.dof.ca.gov/research/demographic/reports/projections/p-3/</a>. July 2007. Accessed Sept 28 2011.
- \_\_\_\_\_. 1990. E-4 Population Estimates for California Cities and Counties, January 1, 1981 to January 1, 1990, Sacramento, California. <a href="http://www.dof.ca.gov/research/demographic/reports/estimates">http://www.dof.ca.gov/research/demographic/reports/estimates</a>. January 1990.
- California Gazetteer. 2011. Riverside County, CA, Hospitals. <a href="http://california.hometownlocator.com/features/cultural,class,hospital,scfips,06065.cfm">http://california.hometownlocator.com/features/cultural,class,hospital,scfips,06065.cfm</a>. Accessed September 20 2011.

- California Highway Patrol. 2011. CHP Border Division. <a href="http://www.chp.ca.gov/depts\_divs\_offs/601.html">http://www.chp.ca.gov/depts\_divs\_offs/601.html</a>. Accessed September 20, 2011.
- Education Data Partnership. 2011. County Reports, Riverside 2009-2010. Sacramento, California, December 2011. <a href="http://www.ed-data.k12.ca.us/App\_Resx/EdDataClassic/fsTwoPanel.aspx?#!bottom=/\_layouts/EdDataClassic/profile.asp?Tab=0&level=05&reportnumber=16">reportnumber=16</a>. Accessed September 20, 2011.
- Riverside County Board of Supervisors. 2011. "Submittal to the Board of Supervisors, County of Riverside, State of California: Board Policy B-29 Pertaining to Solar Power Plants." <a href="http://rivcocob.com/agenda/2011/09">http://rivcocob.com/agenda/2011/09</a> 27 11/03.02.pdf. Accessed October 19, 2011.
- Riverside County Fire Department. 2011. Fire Stations. <a href="http://www.rvcfire.org/opencms/facilities/FireStations/">http://www.rvcfire.org/opencms/facilities/FireStations/</a>. Accessed September 20, 2011.
- Riverside County Sheriff's Department. 2011. Sheriff's Stations and Contract Cities. <a href="http://www.riversidesheriff.org">http://www.riversidesheriff.org</a>. Accessed September 20, 2011.
- Riverside County. 2003. County of Riverside General Plan and Desert Center Area Plan. October 2003.
- U.S. Census Bureau. 2011. Poverty Thresholds for 2010 by Size of Family and Number of Related Children Under 18 Years. <a href="http://www.census.gov/hhes/www/cpstables/032011/pov/new35\_000.htm">http://www.census.gov/hhes/www/cpstables/032011/pov/new35\_000.htm</a>. Accessed September 21, 2011. Last modified September 13, 2011.
  2010a. Poverty Thresholds 1999. <a href="http://www.census.gov/hhes/www/poverty/data/threshld/thresh99.html">http://www.census.gov/hhes/www/poverty/data/threshld/thresh99.html</a>. Accessed September 21, 2011. Last Modified September 16, 2010.
  2010b. Small Area Income and Poverty Estimates Counties in California: 2009. Final Release Date: December 2010. <a href="http://www.census.gov/did/www/saipe/data/statecounty/data/2009.html">http://www.census.gov/did/www/saipe/data/statecounty/data/2009.html</a>. Accessed September 21, 2011.

## SECTION 3.16 – ENVIRONMENTAL JUSTICE

- BLS (Bureau of Labor Statistics). 2011a. Labor force data by county, not seasonally adjusted, June 2010 to July 2011(p). <a href="http://www.bls.gov/lau/#tables">http://www.bls.gov/lau/#tables</a>. Accessed September 20, 2011.
- \_\_\_\_\_. 2011be. Local Area Unemployment Statistics, California. 2010 to 2011. http://www.bls.gov/lau/. Accessed September 20, 2011.
- CADOF (California Department of Finance). 2011a. E-2 California County Population Estimates and Components of Change by Year, July 1, 2000-2010. Sacramento, California. <a href="http://www.dof.ca.gov/research/demographic/reports/estimates/e-2/2000-10/view.php">http://www.dof.ca.gov/research/demographic/reports/estimates/e-2/2000-10/view.php</a>. Accessed September 20, 2011.
- \_\_\_\_\_\_. 2011b. E-4 Population Estimates for Cities, Counties and the State, 2000–2010, with 2010 Benchmark. Sacramento, California. <a href="http://www.dof.ca.gov/research/demographic/reports/estimates/e-4/2001-10/view.php">http://www.dof.ca.gov/research/demographic/reports/estimates/e-4/2001-10/view.php</a>. Accessed September 20, 2011.
- \_\_\_\_\_. 2011c. E-5 Population and Housing Estimates for Cities, Counties, and the State, 2010-2011, with 2010 Benchmark. Sacramento, California. http://www.dof.ca.gov/



- BLM and CDFG (U.S. Department of the Interior, Bureau of Land Management, and California Department of Fish and Game. 2002. Northern and Eastern Colorado (NECO) Desert Coordinated Management Plan and Final Environmental Impact Statement. BLM, California Desert District and CDFG, Inland, Deserts, and Eastern Sierra Region.
- Jette, C., A. Blotkamp, Y. Le, S. J. Hollenhorst. 2011. Joshua Tree National Park: Winter 2010. National Park Service, Fort Collins, Colorado.
- Riverside County. 2003. County of Riverside General Plan and Desert Center Area Plan. October 2003.

#### SECTION 3.18 – TRANSPORTATION AND PUBLIC ACCESS

- AirNav, LLC. 2010. Federal Aviation Administration Information. <a href="http://www.airnav.com/airports/us/CA">http://www.airnav.com/airports/us/CA</a>. Accessed September 2011.
- BLM (U.S. Department of the Interior, Bureau of Land Management). 2011. Desert Sunlight Solar Farm Project California Desert Conservation Area Plan Amendment and Final Environmental Impact Statement. Palm Springs—South Coast Field Office. Section 3.15 Transportation and Appendix I. Traffic Study. April. <a href="http://www.blm.gov/ca/st/en/fo/palmsprings/Solar Projects/Desert Sunlight.html">http://www.blm.gov/ca/st/en/fo/palmsprings/Solar Projects/Desert Sunlight.html</a>. Accessed September 2011.
- \_\_\_\_\_. 1980. California Desert Conservation Area Plan. 1980, as amended March 1999. <a href="http://www.blm.gov/pgdata/etc/medialib/blm/ca/pdf/cdd/cdcaplan.Par.15259.File.dat/CA\_Desert\_.pdf">http://www.blm.gov/pgdata/etc/medialib/blm/ca/pdf/cdd/cdcaplan.Par.15259.File.dat/CA\_Desert\_.pdf</a>. Accessed September 2011.
- BLM and USFS (Bureau of Land Management and United States Forest Service). 2011.

  National Integrated Land System, Geocommunicator Internet mapping application. <a href="http://www.geocommunicator.gov/GeoComm/index.shtm">http://www.geocommunicator.gov/GeoComm/index.shtm</a>. Accessed February 8, 2010.
- Caltrans (California Department of Transportation). 2010. 2010 Annual Average Daily Traffic, (2010 ADDT). <a href="http://traffic-counts.dot.ca.gov/2010all/2010AADT.xlsx">http://traffic-counts.dot.ca.gov/2010all/2010AADT.xlsx</a>. Accessed September 2011.
- Eagle Crest Energy Company. 2008. Eagle Mountain Pumped Storage Project Draft License Application, Exhibit E, Volume 1, Public Information. June 2008. <a href="http://www.eaglecrestenergy.com/pdfs/Exhibit\_E\_080616.pdf">http://www.eaglecrestenergy.com/pdfs/Exhibit\_E\_080616.pdf</a>. Accessed September 2011.
- Google Earth. 2011. Google Earth Aerial Photographs. Accessed September 2011.
- RCTLMA (County of Riverside Transportation and Land Management Agency). 2003. General Plan Final Program Environmental Impact Report, Volume 1. Riverside County. <a href="http://www.rctlma.org/genplan/content/eir/volume1.html#4.16">http://www.rctlma.org/genplan/content/eir/volume1.html#4.16</a>. Accessed October 2011.
- Riverside County Planning Department. 2009. County of Riverside Planning Department Staff Report, Plot Plan No. 23577, Applicant: Chuckwalla Valley Associates, Inc. September 2009. <a href="http://www.rctlma.org/planning/content/hearings/dh/dh2009/agendas/idh\_082009/sr\_4.1.pdf">http://www.rctlma.org/planning/content/hearings/dh/dh2009/agendas/idh\_082009/sr\_4.1.pdf</a>. Accessed September 2011.
- Riverside County. 2003. County of Riverside General Plan and Desert Center Area Plan. October 2003. <a href="http://www.rctlma.org/genplan/general\_plan\_2008/area\_plan\_vol\_2/">http://www.rctlma.org/genplan/general\_plan\_2008/area\_plan\_vol\_2/</a> Desert\_Center\_Area\_Plan\_2008.pdf. Accessed September 2011.

- State of California. 2000. California Military Land Use Compatibility Analyst Report. <a href="http://sample1.projects.atlas.ca.gov/Calmap8/index.html">http://sample1.projects.atlas.ca.gov/Calmap8/index.html</a>.
- TRB (Transportation Research Board). 2000. Highway Capacity Manual, Washington, D.C. December 2000.

# **SECTION 3.19 – VISUAL RESOURCES**

None

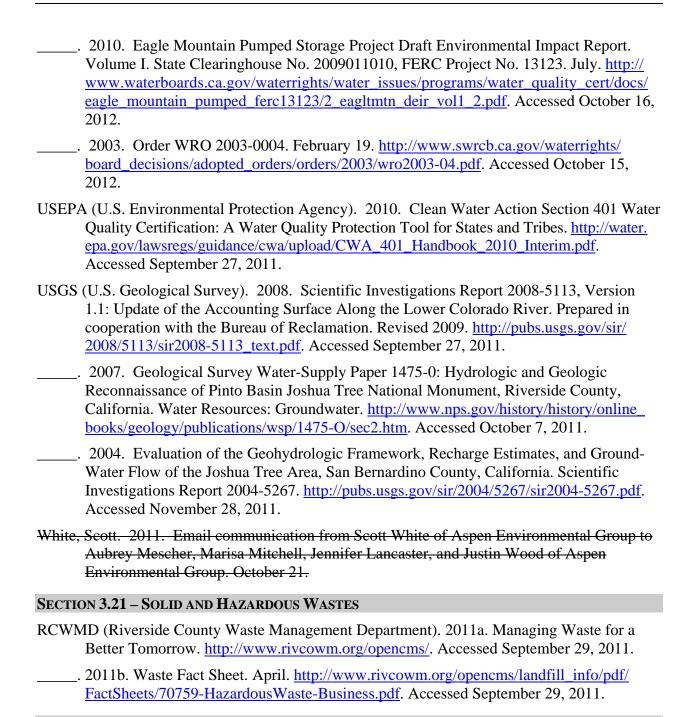
## **SECTION 3.20 – WATER RESOURCES**

- AECOM (Architecture, Engineering, Consulting, Operations and Maintenance). 2011. Desert Sunlight Solar Farm Project: Response to Public Comments Regarding Potential Relationship Between Groundwater Pumping Levels and Impacts to the Colorado River. Appendix O Accounting Surface Technical Memorandum. Prepared for Bureau of Land Management, Palm Springs South Coast Field Office. January 5. <a href="http://www.blm.gov/pgdata/etc/medialib/blm/ca/pdf/palmsprings/desert\_sunlight.Par.92719.File.dat/Desert%20Sunlight%20FEIS%20appendix%20N-O.pdf">http://www.blm.gov/pgdata/etc/medialib/blm/ca/pdf/palmsprings/desert\_sunlight.Par.92719.File.dat/Desert%20Sunlight%20FEIS%20appendix%20N-O.pdf</a>. Accessed October 19, 2012.
- BLM (U.S. Department of the Interior, Bureau of Land Management). 2012. Personal communication from Peter Godfrey, BLM California Desert District, to Aubrey Mescher, Aspen Environmental Group. Transmitted via electronic mail. October 15.
- \_\_\_\_\_\_. 2011a. Plan Amendment/Final EIS for the Palen Solar Power Project, Volume 1 of 2, Chapter 3: Affected Environment. May. <a href="http://www.blm.gov/pgdata/etc/medialib/blm/ca/pdf/palmsprings/Palen\_Solar\_Power\_Project.Par.76983.File.dat/Vol1\_Palen%20PA-FEIS\_ch3.pdf">http://www.blm.gov/pgdata/etc/medialib/blm/ca/pdf/palmsprings/Palen\_Solar\_Power\_Project.Par.76983.File.dat/Vol1\_Palen%20PA-FEIS\_ch3.pdf</a>. Accessed October 4, 2011.
- \_\_\_\_\_\_. 2011b. Desert Sunlight Solar Farm Project California Desert Conservation Area Plan Amendment and Final Environmental Impact Statement. Palm Springs—South Coast Field Office. April. Volume 1: Executive Summary and Chapters 1 through 3.
- \_\_\_\_\_\_. 2010. Plan Amendment / Final EIS for the Genesis Solar Energy Project, Volume 1 of 3. August. <a href="http://www.blm.gov/pgdata/etc/medialib/blm/ca/pdf/palmsprings/genesis.Par.">http://www.blm.gov/pgdata/etc/medialib/blm/ca/pdf/palmsprings/genesis.Par.</a>
  <a href="mailto:93917.File.dat/Vol1\_Genesis%20PA-FEIS\_0cover-ch1-ch2-Intro-PropAction.pdf">93917.File.dat/Vol1\_Genesis%20PA-FEIS\_0cover-ch1-ch2-Intro-PropAction.pdf</a>.
  <a href="mailto:Accessed October 19">Accessed October 19</a>, 2011.
- . 2001. California Water Rights Fact Sheet. August 15. <a href="http://www.blm.gov/nstc/WaterLaws/pdf/California.pdf">http://www.blm.gov/nstc/WaterLaws/pdf/California.pdf</a>. Accessed October 19, 2011.
- Buddemeier, R. W., and Schloss, J. A. 2000. Groundwater Storage and Flow. November 21. <a href="http://www.kgs.ku.edu/HighPlains/atlas/apgengw.htm">http://www.kgs.ku.edu/HighPlains/atlas/apgengw.htm</a>. Accessed October 4, 2011.
- CDPH (California Department of Public Health). 2007. Drinking Water Source Assessment and Protection (DWSAP) Program. <a href="http://www.cdph.ca.gov/certlic/drinkingwater/Pages/DWSAP.aspx">http://www.cdph.ca.gov/certlic/drinkingwater/Pages/DWSAP.aspx</a>. Accessed December 8, 2011.
- CEC (California Energy Commission). 2009. Application for Certification for the Genesis Solar Energy Project. November 30. <a href="http://www.energy.ca.gov/sitingcases/genesis\_solar/documents/applicant/2009-12-15\_Data\_Responses\_to\_Set\_1A\_TN-54453.pdf">http://www.energy.ca.gov/sitingcases/genesis\_solar/documents/applicant/2009-12-15\_Data\_Responses\_to\_Set\_1A\_TN-54453.pdf</a>. Accessed October 22, 2011.



- \_\_\_\_\_\_\_. 2011. Definitions of FEMA Flood Zone Designations: Undetermined Risk Areas. <a href="http://www.msc.fema.gov/webapp/wcs/stores/servlet/info?storeId=10001&catalogId=10001&langId=-1&content=floodZones&title=FEMA%20Flood%20Zone%20Designations">http://www.msc.fema.gov/webapp/wcs/stores/servlet/info?storeId=10001&catalogId=10001&langId=-1&content=floodZones&title=FEMA%20Flood%20Zone%20Designations</a>.

  Accessed September 30, 2011.
- \_\_\_\_\_\_. 2008. Flood Insurance Rate Map 06065CIND2A, Map Index Sheet 2 of 2: Riverside County and Incorporated Areas, California. Effective Date: August 28. <a href="http://www.msc.fema.gov/webapp/wcs/stores/servlet/FemaWelcomeView?storeId=10001&catalogId=10001&langId=-1&userType=G">http://www.msc.fema.gov/webapp/wcs/stores/servlet/FemaWelcomeView?storeId=10001&catalogId=10001&langId=-1&userType=G</a>. Accessed September 30, 2011.
- FERC (Federal Energy Regulatory Commission). 2010. Draft Environmental Impact Statement for Hydropower License. Eagle Mountain Pumped Storage Hydroelectric Project FERC Project No. 13123-002. December. <a href="http://www.ferc.gov/industries/hydropower/enviro/eis/2010/12-23-10.asp">http://www.ferc.gov/industries/hydropower/enviro/eis/2010/12-23-10.asp</a>. Accessed October 16, 2012.
- Godfrey, G, Ludwig, N, Salve, R. 2012. Groundwater and Large-Scale Renewable Energy Projects on Federal Land: Chuckwalla Valley Groundwater Basin. Arizona Hydrological Society 2012 Annual Water Symposium. September.
- JR Associates. 2009. Geophysical Investigation at the Ford Dry Lake Site Near Blythe in Riverside County, California. August 26. <a href="http://www.energy.ca.gov/sitingcases/genesis\_solar/documents/applicant/afc/volume\_2/Appendix%20D.%20Water%20Resources/D.5%20Geophysical%20Invest/Appendix%20D.5.PDF">http://www.energy.ca.gov/sitingcases/genesis\_solar/documents/applicant/afc/volume\_2/Appendix%20D.%20Water%20Resources/D.5%20Geophysical%20Invest/Appendix%20D.5.PDF</a>. Accessed October 4, 2011.
- Ludwig, Noel. 2011. Desert Harvest Groundwater Comments. Written communication sent via electronic mail by Noel Ludwig, Hydrologist, California Desert District of the U.S. Bureau of Land Management, to Marisa Mitchell, Project Manager, Aspen Environmental Group. December 6.
- NPS (National Park Service, Joshua Tree National Park). 2012. Comments on the Final EIS for the Eagle Mountain Pumped Storage Hydroelectric Project, FERC No. 13123-002; Riverside County, California. Written communication submitted by Willie Taylor, NPS Office of Environmental Policy and Compliance, to Kimberly Bose, Federal Energy Regulatory Commission. February 29.
- \_\_\_\_\_. 2010. Standard Review Form: Draft Environmental Impact Report, Eagle Crest Energy Pumped Storage. October 4.
- PHB & Associates, Inc. 2009. Preliminary Flood Plan & Hydrology Analysis for Eagle Mountain Area, California. January 22.
- RCFCWCD (Riverside County Flood Control and Water Conservation District). 2011. Floodplain Management: District Floodplain Management. <a href="http://rcflood.org/FloodPlain.aspx">http://rcflood.org/FloodPlain.aspx</a>. Accessed December 13, 2011.
- SWRCB (State Water Resources Control Board). 2012. Water Words Glossary and Definitions. Updated 02/16/11. <a href="http://www.swrcb.ca.gov/publications\_forms/available\_documents/water-words.shtml">http://www.swrcb.ca.gov/publications\_forms/available\_documents/water-words.shtml</a>. Accessed October 15, 2012.

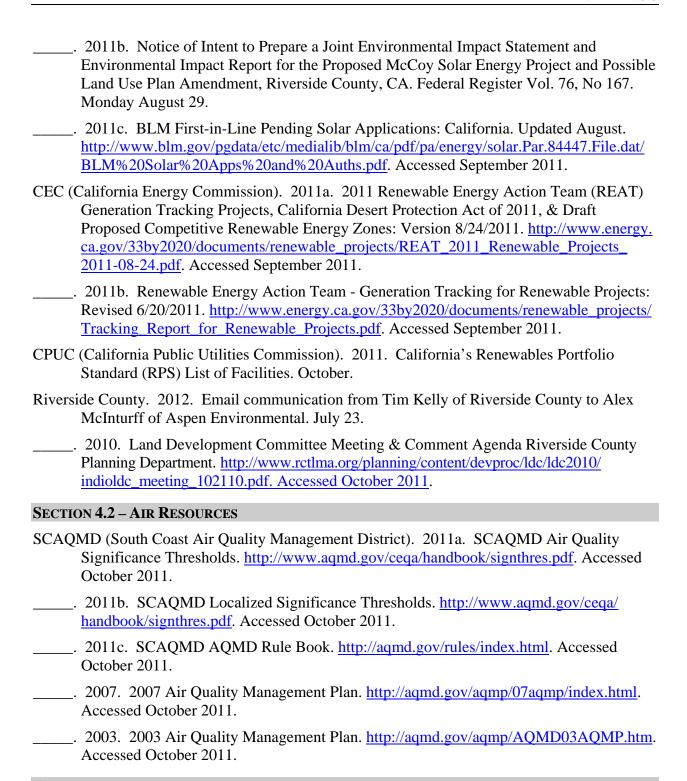


## SECTION 3.22 – CDCA PLAN CONFORMANCE

None

# SECTION 4.1 – ENVIRONMENTAL CONSEQUENCES INTRODUCTION AND OVERVIEW

BLM (U.S. Department of the Interior, Bureau of Land Management). 2011a. Desert Sunlight Solar Farm Project: California Desert Conservation Plan Amendment and Final Environmental Impact Statement DOI Control No. FES 10-39. April. <a href="http://www.blm.gov/ca/st/en/fo/palmsprings/Solar\_Projects/Desert\_Sunlight.html">http://www.blm.gov/ca/st/en/fo/palmsprings/Solar\_Projects/Desert\_Sunlight.html</a>. Accessed September 2011.



### SECTION 4.3 – BIOLOGICAL RESOURCES – VEGETATION

BLM (U.S. Department of the Interior, Bureau of Land Management). 2011a. Desert Sunlight Solar Farm Project California Desert Conservation Area Plan Amendment and Final Environmental Impact Statement. Palm Springs—South Coast Field Office. April.

- \_\_\_\_\_. 2011b. Plan Amendment/Final EIS for the Palen Solar Energy Project. Palm Springs South Coast Field Office. May.
- . 2007. Record of Decision Final Vegetation Treatments Using Herbicides on Bureau of Land Management Lands in 17 Western States Programmatic Environmental Impact Statement. U.S. Department of the Interior. September 20. <a href="http://www.blm.gov/wo/st/en/prog/more/veg\_eis.html">http://www.blm.gov/wo/st/en/prog/more/veg\_eis.html</a>. Accessed October 31, 2011.
- BLM and CDFG (Bureau of Land Management and California Department of Fish and Game). 2002. Proposed Northern & Eastern Colorado Desert Coordinated Management Plan and Final Environmental Impact Statement. Prepared by the BLM California Desert District Office and the CDFG Inland, Desert and Eastern Sierra Region. July.
- Boarman, W. I. 2002. Threats to desert tortoise populations: A critical review of the literature. U.S. Geological Survey, Western Ecological Research Center, Sacramento, California.
- Brooks, M. L., and B. Lair. 2005. Ecological effects of vehicular routes in a desert ecosystem. Report prepared for the United States Geological Survey, Recoverability and Vulnerability of Desert Ecosystems Program. <a href="http://geography.wr.usgs.gov/mojave/rvde">http://geography.wr.usgs.gov/mojave/rvde</a>. March 2.
- DOE and BLM (Department of Energy and the Bureau of Land Management). 2012. Final Programmatic Environmental Impact Statement for Solar Energy Development in Six Southwestern States. DES 10-59. DOE/EIS-0403. December.
- DOE and BLM. 2011. Supplement to the Draft Programmatic Environmental Impact Statement for Solar Energy Development in Six Southwestern States. DES 11-49. DOE/EIS-0403D-S. October.
- Gibson, A. C., M. R. Sharifi and P. W. Rundel. 2004. Resprout characteristics of creosote bush (*Larrea tridentata*) when subjected to repeated vehicle damage. Journal of Arid Environments 57: 411-429.
- Jackson, L. L., and P. W. Comus. 1999. Ecological consequences of agricultural development in a Sonoran Desert valley. Pages 215-254 in R. H. Robichaux (ed.). Ecology of Sonoran Desert Plants and Plant Communities. University of Arizona Press, Tucson.
- Jennings, W. B. 1997. Habitat use and food preferences of the desert tortoise, Gopherus agassizii, in the western Mojave Desert and impacts of off-road vehicles. Proceedings: Conservation, Restoration, and Management of Tortoises and Turtles An International Conference. pp. 42-45.
- Lovich, J. E., and D. Bainbridge. 1999. Anthropogenic Degradation of the Southern California Desert Ecosystem and Prospects for Natural Recovery and Restoration. Environmental Management Vol. 24, No. 3, pp. 309–326.
- Newton, G. A., and V. P. Claassen. 2003. Rehabilitation of Disturbed Lands in California: A Manual for Decision-Making. California Department of Conservation, California Geological Survey. 228 p.
- NISC (National Invasive Species Council). 2008. 2008-2012 National Invasive Species Management Plan. 35 pp. August 1.

- Okin, G. S., B. Murray, and W. H. Schlesinger. 2001. "Degradation of sandy arid shrubland environments: observations, process modeling, and management implications." Journal of Arid Environments. 47:123-144.
- Sharifi, M. R., A. C. Gibson, and P. W. Rundel. 1997. "Surface dust impacts on gas exchange in Mojave Desert shrubs." Journal of Applied Ecology. 34 (4): 837-846.
- Western et al. (Western Area Power Administration, California Energy Commission, and Bureau of Land Management). 2010. Draft Environmental Impact Statement/Staff Assessment for the Solar Reserve LLC Rice Solar Energy Project, Riverside County, California (DOE/EIS-0439). October.

## SECTION 4.4 – BIOLOGICAL RESOURCES – WILDLIFE

- APLIC (Avian Power Line Interaction Committee). 2006. Suggested Practices for Avian Protection on Power Lines: The State of the Art in 2006. Edison Electric Institute, APLIC, and the California Energy Commission. Washington, D.C., and Sacramento, CA. 207 pp.
- Avery, M. L., P. F. Spring, and N. S. Dailey. 1978. Avian mortality at man-made structures: an annotated bibliography. U.S. Fish and Wildlife Service, Biological Services Program, National Power Plant Team. FWS/OBS-75/58. 108 pp.
- Bertolero, A., D. Oro, and A. Besnard. 2007. Assessing the efficacy of reintroduction programmes by modeling adult survival: the example of Hermann's tortoise. Animal Conservation 10:360–368.
- BLM (U.S. Department of the Interior, Bureau of Land Management). 2011. Desert Sunlight Solar Farm Project California Desert Conservation Area Plan Amendment and Final Environmental Impact Statement. Palm Springs—South Coast Field Office. April.
- BLM and CDFG (Bureau of Land Management and California Department of Fish and Game). 2002. Proposed Northern & Eastern Colorado Desert Coordinated Management Plan and Final Environmental Impact Statement. Prepared by the BLM California Desert District Office and the CDFG Inland, Desert and Eastern Sierra Region. July.
- Boarman, W. I. 2003. Managing a Subsidized Predator Population: Reducing Common Raven Predation on Desert Tortoises. *Environmental Management* V32:2 p. 205-217.
- \_\_\_\_\_\_. 2002. Threats to desert tortoise populations: A critical review of the literature. U.S. Geological Survey, Western Ecological Research Center, Sacramento, California.
- Boarman, W. I., M. A. Patten, R. J. Camp, and S. J. Collis. 2006. Ecology of a population of subsidized predators: Common ravens in the central Mojave Desert, California. Journal of Arid Environments. 67 (2006) 248-261.
- CBOC (California Burrowing Owl Consortium). 1993. Burrowing Owl Survey Protocol and Mitigation Guidelines. Alviso, CA 13 pp.
- CDFG (California Department of Fish & Game). 1995. Staff Report on Burrowing Owl Mitigation. Memorandum dated October 17, 1995.

- Dooling, R. J., and A. N. Popper. 2007. The effects of highway noise on birds. Prepared for the California Department of Transportation, Division of Environmental Analysis. September 30.
- DTRO (Desert Tortoise Recovery Office, U.S. Fish and Wildlife Service). 2009. Science Advisory Committee Meeting Summary, March 13, 2009. <a href="http://www.fws.gov/nevada/desert\_tortoise/documents/sac/20090313\_SAC\_meeting\_summary.pdf">http://www.fws.gov/nevada/desert\_tortoise/documents/sac/20090313\_SAC\_meeting\_summary.pdf</a>. Accessed November 4, 2011.
- Esque, T. C., K. E. Nussear, K. K. Drake, A. D. Walde, K. H. Berry, R. C. Averill-Murray, A. P. Woodman, W. I. Boarman, P. A. Medica, J. Mack, and J. S. Heaton. 2010. Effects of subsidized predators, resource variability, and human population density on desert tortoise populations in the Mojave Desert, USA. Endangered Species Research 12: 167-177.
- Field, K. J., C. R. Tracy, P. A. Medica, R. W. Marlow, and P. S. Corn. 2007. Return to the wild: Translocation as a tool in conservation of the desert tortoise (*Gopherus agassizii*). Biological Conservation 136:232–245.
- Germano, J. M., and P. J. Bishop. 2009. Suitability of amphibians and reptiles for translocation. Conservation Biology. 23(1): 7-15.
- Horvath, G., G. Kriska, P. Malik, and B. Robertson. 2009. Polarized light pollution: a new kind of ecological photopollution. Front Ecol Environ. 7(6): 317-325.
- LaPre, L. F. 2012. Personal communication between Scott White of Aspen Environmental Group and Larry LaPre of BLM. May 30.
- Martin, T. E., and G. R. Geupel. 1993. Nest monitoring plots: methods for locating nests and monitoring success. J. Field Ornithology 64: 507-519.
- McCrary, M. D., R. L. McKernan, R. W. Schreiber, W. D. Wagner and T. C. Sciarrotta. 1986. Avian Mortality at a Solar Energy Power Plant. Journal of Field Ornithology. Vol. 57, No. 2, pp. 135-141.
- Nussear, K. E., T. C. Esque, R. D. Inman, Leila Gass, K. A. Thomas, C. S. A. Wallace, J. B. Blainey, D. M. Miller, and R. H. Webb. 2009. Modeling habitat of the desert tortoise (*Gopherus agassizii*) in the Mojave and parts of the Sonoran Deserts of California, Nevada, Utah, and Arizona: U.S. Geological Survey Open-File Report 2009-1102, 18 p.
- Pagel, J. E., D. M. Whittington, and G. T. Allen. 2010. Interim golden eagle technical guidance: inventory and monitoring protocols; and other recommendations in support of eagle management and permit issuance. Division of Migratory Bird management, US Fish and Wildlife Service, Arlington Virginia. 26 pp.
- Rittenhouse, C. D., J. J. Millspaugh, M. W. Hubbard, and S. L. Sheriff. 2007. Movements of translocated and resident three-toed box turtles. Journal of Herpetology. 41:115–121.
- USACE and CDFG (United States Army Corps of Engineers and California Department of Fish and Game). 2009. Newhall Ranch Resource Management and Development Plan and Spineflower Conservation Plan Joint Environmental Impact Statement and Environmental Impact Report. SCH No. 2000011025. <a href="http://www.dfg.ca.gov/regions/5/newhall/docs/">http://www.dfg.ca.gov/regions/5/newhall/docs/</a>.

- USFWS (United States Fish and Wildlife Service). 2011a. Revised Recovery Plan for the Mojave Population of the Desert Tortoise (Gopherus agassizii). U.S. Fish and Wildlife Service, Region 8, Pacific Southwest Region, Sacramento, California. May 6. . 2011b. Biological Opinion on the Desert Sunlight Solar Farm Project, Riverside County, California (CACA 48649). Carlsbad Fish and Wildlife Office, Carlsbad, California. July. 2010a. Preparing for Any Action That May Occur within the Range of the Mojave Desert Tortoise (Gopherus agassizii). 2010 Field Season. Unpublished Report, Ventura Fish and Wildlife Office, Ventura, California. 18 pp. 2010b. Translocation of Desert Tortoises (Mojave Population) From Project Sites: Plan Development Guidance. Unpublished Report, August 2010, Ventura Fish and Wildlife Office, Ventura, California. 11 pp. . 2010c. Region 8 Interim Guidelines for the Development of a Project-Specific Avian and Bat Protection Plan for Solar Energy Plants and Related Transmission Facilities. Pacific Southwest Region. 23 pp. . 2009. Desert Tortoise Field Manual. http://www.fws.gov/ventura/species\_information/ protocols\_guidelines/
- Zouhar, K., J. K. Smith, S. Sutherland, and M. L. Brooks. 2008. Wildland Fire in Ecosystems: Fire and Nonnative Invasive Plants. General Technical Report RMRSGTR-42-Vol. 6, USDA Forest Service Rocky Mountain Research Station, Ogden, Utah: 355 pp.

## **SECTION 4.5 – CLIMATE CHANGE**

- SCAQMD (South Coast Air Quality Management District). 2008. BOARD MEETING DATE: December 5, 2008 AGENDA NO. 31 Interim CEQA GHG Significance Threshold for Stationary Sources, Rules and Plans. <a href="http://www.aqmd.gov/hb/2008/December/081231a.">http://www.aqmd.gov/hb/2008/December/081231a.</a> htm. Accessed October 2011.
- USEPA (United States Environmental Protection Agency). 2011. How clean is the electricity I use? Power Profiler. <a href="http://www.epa.gov/cleanenergy/energy-and-you/how-clean.html">http://www.epa.gov/cleanenergy/energy-and-you/how-clean.html</a>.
- Wohlfahrt, Georg, et al. 2008. Large Annual Net Ecosystem CO<sub>2</sub> Uptake at a Mojave Desert Ecosystem. EGU 2008, April 15, 2008, Vienna.

## **SECTION 4.6 – CULTURAL RESOURCES**

- Akyuz, Linda. 2012. DRAFT A BLM Class III Cultural Resources Inventory for the Desert Harvest Solar Farm Project and Three Gen-Tie Alternatives Desert Center Vicinity, Riverside County, California. Prepared by Chambers Group. Prepared for the Bureau of Land Management.
- Bean, Lowell John, and James Toenjes. 2010. Native American Ethnographic Resources Report for the Proposed Blythe, Palen And Genesis Solar Power Projects, Riverside County, California. Prepared for California Energy Commission, Sacramento, California. Prepared under contract with Environmental Science Associates (ESA).
- Bischoff, Matt C. 2000. The Desert Training Center/California-Arizona Maneuver Area, 1942-1944: Historical and Archaeological Contexts. Statistical Research, Inc., Tucson, Arizona.

- Bischoff, Matt, and Scott Baxter. 2010. Documenting the Desert Training Center and California-Arizona Maneuver Area Cultural Landscape-DRAFT. Prepared by Past Forward, Inc. Prepared for the California Energy Commission.
- Chandler, Evelyn, Robert Cunningham, Elizabeth Denniston, Cary Cotterman, William Sharp, and Roger Mason. 2010b. Cultural Resources Evaluation of 57 Resources for the Desert Sunlight Solar Farm Project Desert Center Vicinity, Riverside County, California. ECORP, Redlands.
- Chandler, Evelyn, Robert Cunningham, Elizabeth Denniston, Jennifer Howard, Melanie Knypstra, and Stephen Pappas. 2010a. Class III Cultural Resources Inventory of the Desert Sunlight Solar Farm Project: Desert Center Vicinity, Riverside County, California, Final Draft. Submitted to: U.S. Department of the Interior, Bureau of Land Management Renewable Energy Coordinating Office, Palm Springs, CA. Submitted by:ECORP Consulting, Inc., Redlands, CA.
- Chandler, Evelyn, Robert Cunningham, Elizabeth Denniston, Cary Cotterman, William Sharp, and Roger Mason. 2011. Cultural Resources Evaluation of 57 Resources for the Desert Sunlight Solar Farm Project Desert Center Vicinity, Riverside County, California. ECORP, Redlands.
- Goldberg, Susan and Dennis McDougall. 2012. DRAFT Third Party Review of Archaeological and Built Environment Reports by Chambers Group For Desert Harvest Solar Farm Project, Desert Center Vicinity, Riverside County, California. Applied Earthworks, Hemet.
- Laylander, Don and Jerry Schaefer. 2010. Draft Chuckwalla Valley Prehistoric Trails Network Cultural Landscape: Historic Context, Research Questions, and Resource Evaluation Criteria. Prepared for California Energy Commission, Sacramento, California. Prepared by ASM Affiliates, Inc., Carlsbad, California, under contract with Aspen Environmental Group, Agoura Hills, California. With a contribution by Lowell John Bean and James Toenjes.

## SECTION 4.7 – PALEONTOLOGICAL RESOURCES

- Aron, G., and J. Kelly. 2011. Confidential Paleontological Survey Report: Desert Sunlight Solar Farm Project. Prepared of First Solar, Inc., Oakland, California and ECORP Consulting, Inc., Redlands California, prepared by Paleo Solutions, Costa Mesa, California.
- Roeder, M. A. Paleontological. 2012. DRAFT A BLM Paleontological Resources
  Assessment, Desert Harvest Solar Project and Gen-Tie Line, Desert Center, Riverside
  County, California. Prepared for Bureau of Land Management, Palm Springs Field Office
  and enXco Development Corporation, San Ramon, California prepared by Chambers
  Group, Inc., Redlands, California.
- \_\_\_\_\_\_. 2011. Records Search and Potential Fossil Yield Classification, Desert Harvest Solar Project and Gen-Tie Line, Desert Center, Riverside County, California. Prepared for Bureau of Land Management, Palm Springs Field Office and enXco Development Corporation, San Ramon, California prepared by Chambers Group, Inc., Redlands, California.

- Roeder, M. A. 2011. Records Search and Potential Fossil Yield Classification, Desert Harvest
  Solar Project and Gen-Tie Line, Desert Center, Riverside County, California. Prepared by
  Chambers Group, Inc., Redlands, Calif., for the Bureau of Land Management, Palm
  Springs Field Office and enXco Development Corporation, San Ramon, California.
- Roeder, M.A. 2012a. DRAFT- A BLM Paleontological Resources Assessment. Desert Harvest
  Solar Project and Gen-Tie Line, Desert Center, Riverside County, California. Prepared by
  Chambers Group, Inc., Redlands, Calif., for the Bureau of Land management, Palm
  Springs Field Office and Enxco Development Corporation. January 2012.
- Roeder, M.A. 2012b. FINAL- A BLM Paleontological Resources Assessment. Desert Harvest
  Solar Project and Gen-Tie Line, Desert Center, Riverside County, California. Prepared by
  Chambers Group, Inc., Redlands, Calif., for the Bureau of Land management, Palm
  Springs Field Office and Enxco Development Corporation. September 2012

#### SECTION 4.8 – FIRE AND FUELS MANAGEMENT

None

## SECTION 4.9 – SOILS

- BLM (U.S. Department of the Interior, Bureau of Land Management). 2011. Desert Sunlight Solar Farm Project California Desert Conservation Area Plan Amendment and Final Environmental Impact Statement. Palm Springs—South Coast Field Office. <a href="http://www.blm.gov/ca/st/en/fo/palmsprings/Solar\_Projects/Desert\_Sunlight.html">http://www.blm.gov/ca/st/en/fo/palmsprings/Solar\_Projects/Desert\_Sunlight.html</a>. Accessed October 22, 2011.
- Riverside County. 2003. County of Riverside General Plan and Desert Center Area Plan. October 2003.

## SECTION 4.10 - ENERGY AND MINERAL RESOURCES

- BLM (U.S. Department of the Interior, Bureau of Land Management). 2010. Solar Energy Development Draft Programmatic Environmental Impact Statement. Chapter 5: Impacts of Solar Energy Development and Potential Mitigation Measures. <a href="http://solareis.anl.gov/documents/dpeis/Solar\_DPEIS\_Chapter\_5.pdf">http://solareis.anl.gov/documents/dpeis/Solar\_DPEIS\_Chapter\_5.pdf</a>. Accessed October 12, 2011.
- Federal Register. 2011. Rules and Regulations. Volume 76, Number 80. Tuesday, April 26.

## SECTION 4.11 - LANDS AND REALTY

- California Department of Conservation, Division of Land Resource Protection. 2006. Riverside County Williamson Act Lands 2007. <a href="ftp://ftp.conservation.ca.gov/pub/Dlrp/WA/Map%20">ftp://ftp.conservation.ca.gov/pub/Dlrp/WA/Map%20</a> and%20PDF/Riverside/RiversideWA 07\_08.pdf. Accessed October 19, 2011.
- Riverside County. 2009. Riverside County Zoning Ordinance (Ordinance 348), Amended through Ordinance No. 348.4647. <a href="http://www.tlma.co.riverside.ca.us/planning/content/zoning/ordnance/ord348\_toc.html#zones">http://www.tlma.co.riverside.ca.us/planning/content/zoning/ordnance/ord348\_toc.html#zones</a>. Accessed October 22, 2011.
- . 2003. County of Riverside General Plan and Desert Center Area Plan. October 2003.
- SWRCB (State Water Resources Control Board). 2010. Eagle Mountain Pumped Storage Project Draft EIR. <a href="http://www.swrcb.ca.gov/waterrights/water\_issues/programs/water-">http://www.swrcb.ca.gov/waterrights/water\_issues/programs/water-</a>

quality\_cert/docs/eagle\_mountain\_pumped\_ferc13123/2\_eagltmtn\_deir\_vol1\_2.pdf. Accessed October 28, 2011.

#### SECTION 4.12 – NOISE AND VIBRATION

- BLM (U.S. Department of the Interior, Bureau of Land Management). 2011. Desert Sunlight Solar Farm Project California Desert Conservation Area Plan Amendment and Final Environmental Impact Statement for the Palm Springs South Coast Field Office, Palm Springs, California. CACA #48649. April.
- CEQANet. 2012. Search for "Silverado" in State Clearinghouse CEQA database. <a href="http://www.ceqanet.ca.gov/ProjectList.asp">http://www.ceqanet.ca.gov/ProjectList.asp</a>. Accessed August 7.
- FICUN (Federal Interagency Committee on Urban Noise). 1980. Guidelines for Considering Noise in Land Use Planning and Control. Washington, DC. <a href="http://www.wyle.com/ServicesSolutions/science/EMMA/AcousticandVibrationConsulting/Resources/DocumentLibrary/NoiseGuidance/Pages/ficun.aspx">http://www.wyle.com/ServicesSolutions/science/EMMA/AcousticandVibrationConsulting/Resources/DocumentLibrary/NoiseGuidance/Pages/ficun.aspx</a>. Accessed September 26, 2011.
- First Solar. 2011. "First Solar Sells 550-Megawatt Desert Sunlight Solar Farm, Among World's Largest". September 30. <a href="http://investor.firstsolar.com/releasedetail.cfm?ReleaseID=610018">http://investor.firstsolar.com/releasedetail.cfm?ReleaseID=610018</a>. Accessed October 4, 2011.
- Hernandez, Kroone & Associates. 2012. Traffic Study for Desert Harvest Solar Project, Desert Center, California. Prepared for Aspen Environmental Group. January. [see Appendix H].
- Riverside County. 2007. http://www.clerkoftheboard.co.riverside.ca.us/ords/800/847.pdf. Accessed September 26, 2011.
- \_\_\_\_\_\_. 2003. County of Riverside General Plan, Chapter 7: Noise Element. October 2003. <a href="http://www.tlma.co.riverside.ca.us/genplan/content/gp/chapter07.html">http://www.tlma.co.riverside.ca.us/genplan/content/gp/chapter07.html</a>. Accessed September 26, 2011.
- . 19, . http://www.clerkoftheboard.co.riverside.ca.us/ords/800/847.pdf. Accessed September 26, 2011.
- USEPA (United States Environmental Protection Agency). 1974. Information on Levels of Environmental Noise Requisite to Protect Public Health and Welfare with an Adequate Margin of Safety. (EPA 550/9-74-004.) U.S. Government Printing Office. Washington, DC. http://www.nonoise.org/library/levels74/levels74.htm. Accessed September 26, 2011.

## SECTION 4.13 – PUBLIC HEALTH AND SAFETY

- Baker, Scott. 2011. Captain of Lake Tamarisk Fire Department. Personal communication with Amy Morris from Aspen Environmental Group. November 1, 2011.
- BLM (U.S. Department of the Interior, Bureau of Land Management). 2011. Final EIS/EIR for the Desert Sunlight Solar Farm Project. Section 3.11 Public Health and Safety and Appendix J Phase I Environmental Site Assessment Report. April. <a href="http://www.blm.gov/ca/st/en/fo/palmsprings/Solar\_Projects/Desert\_Sunlight.html">http://www.blm.gov/ca/st/en/fo/palmsprings/Solar\_Projects/Desert\_Sunlight.html</a>. Accessed October 2011.

- First Solar. 2009. Independent Studies. <a href="http://www.firstsolar.com/en/CdTe.php">http://www.firstsolar.com/en/CdTe.php</a>. Accessed October 2011.
- Fthenakis, V., and K. Zweibel. 2003. CdTe PV: Real and Perceived EHS Risks. Presented at the 2003 NCPV Meeting.
- Lange, N. 1973. Handbook of Chemistry. McGraw Hill.
- Riverside County. 2006. Riverside County Operational Area. Emergency Operations Plan.

  <a href="http://www.rvcfire.org/opencms/functions/oes/EmergencyManagement/PlansandPublications/RIVERSIDE COUNTY\_OPERATIONAL\_AREA\_EMERGENCY\_OPERATIONS\_PLAN\_xEOPx.html">http://www.rvcfire.org/opencms/functions/oes/EmergencyManagement/PlansandPublications/RIVERSIDE COUNTY\_OPERATIONAL\_AREA\_EMERGENCY\_OPERATIONS\_PLAN\_xEOPx.html</a>. Accessed October 31, 2011.
- \_\_\_\_\_\_. 2003. County of Riverside General Plan and Desert Center Area Plan. October 2003. <a href="http://www.rctlma.org/genplan/general\_plan\_2008/area\_plan\_vol\_2/Desert\_Center\_Area\_Plan\_2008.pdf">http://www.rctlma.org/genplan/general\_plan\_2008/area\_plan\_vol\_2/Desert\_Center\_Area\_Plan\_2008.pdf</a>. Accessed October 2011.
- Zayed, P., and S. Philippe. 2009. Acute Oral and Inhalation Toxicities in Rats with Cadmium Telluride. International Journal of Toxicology. Vol. 28, No. 4, 259-265. <a href="http://ijt.sagepub.com/content/28/4/259.abstract">http://ijt.sagepub.com/content/28/4/259.abstract</a>. Accessed October 2011.

## **SECTION 4.14 – RECREATION**

BLM (U.S. Department of the Interior, Bureau of Land Management). 2010/2011. Desert Sunlight Solar Farm Project California Desert Conservation Area Plan Amendment and Final Environmental Impact Statement. <a href="http://www.blm.gov/ca/st/en/fo/palmsprings/Solar\_Projects/Desert\_Sunlight.html">http://www.blm.gov/ca/st/en/fo/palmsprings/Solar\_Projects/Desert\_Sunlight.html</a>. Accessed October 22, 2011.

## SECTION 4.15 – SOCIAL AND ECONOMIC SETTING

- BEA (Bureau of Economic Analysis). 2011. CA25N Total Full-time and Part-time Employment by NAICS Industry. <a href="http://www.bea.gov/iTable/iTable.cfm?reqid=70&step=1&isuri=1&acrdn=5">http://www.bea.gov/iTable/iTable.cfm?reqid=70&step=1&isuri=1&acrdn=5</a>. Accessed on Oct. 19, 2011.
- BLM (U.S. Department of the Interior, Bureau of Land Management). 2010. Blythe Solar Power Project Final Environmental Impact Statement. August 2010.
- \_\_\_\_\_\_. <u>20102011</u>. Desert Sunlight Solar Farm Project California Desert Conservation Area Plan Amendment and Final Environmental Impact Statement. <a href="http://www.blm.gov/ca/st/en/fo/palmsprings/Solar\_Projects/Desert\_Sunlight.html">http://www.blm.gov/ca/st/en/fo/palmsprings/Solar\_Projects/Desert\_Sunlight.html</a>. Accessed October 22, 2011.
- CAEDD (California Employment Development Department). 2011. Riverside-San Bernardino-Ontario Metropolitan Statistical Area (Riverside County). <a href="http://www.calmis.ca.gov/file/lfmonth/rive\$pds.pdf">http://www.calmis.ca.gov/file/lfmonth/rive\$pds.pdf</a>. Accessed Oct. 24, 2011.
- Hoen, Ben, Ryan Wiser, Peter Cappers, Mark Thayer, Gautam Sethi. 2009. "The Impact of Wind Power Projects on Residential Property Values in the United States: A Multi-Site Hedonic Analysis." Ernest Orlando Lawrence Berkeley National Laboratory, Environmental Energy Technologies Division. <a href="http://eetd.lbl.gov/ea/ems/reports/lbnl-2829e.pdf">http://eetd.lbl.gov/ea/ems/reports/lbnl-2829e.pdf</a>. Accessed Oct. 24, 2011.
- Kinnard, William N., Jr., and Sue Ann Dickey. 1995. "A Primer on Proximity Impact Research: Residential Property." Real Estate Issues. April.

- McCann, Richard. 1999. "A Review of the Literature on Property Value Impacts from Industrial Activities." M. Cubed (Working Paper). October.
- Metz, William C., Tim Allison, David E. Clark. 1997. "Does Utility Spent Nuclear Fuel Storage Affect Local Property Values?" Radwaste. May.
- Office of Energy Efficiency and Renewable Energy and Bureau of Land Management. 2010. Solar Energy Development Programmatic Environmental Impact Statement (PEIS). <a href="http://solareis.anl.gov/maps/alternatives/index.cfm">http://solareis.anl.gov/maps/alternatives/index.cfm</a>. Accessed Oct. 19, 2011.
- Sterzinger, George, Fredrick Beck, Damian Kostiuk. 2003. "The Effect of Wind Development on Local Property Values." Renewable Energy Policy Project, Analytical Report. May. <a href="http://www.repp.org/articles/static/1/binaries/wind\_online\_final.pdf">http://www.repp.org/articles/static/1/binaries/wind\_online\_final.pdf</a>. Accessed Oct. 24, 2011.

## SECTION 4.16 – ENVIRONMENTAL JUSTICE

U.S. Census Bureau. 2010. Race, Combinations of Two Races, and Not Hispanic or Latino: 2010 in Blocks 1400 through 1499 and Block 1851 in Block Group 1 Census Tract 469. 2010 Summary File 1. <a href="http://factfinder2.census.gov/faces/nav/jsf/pages/searchresults.xhtml?refresh=t">http://factfinder2.census.gov/faces/nav/jsf/pages/searchresults.xhtml?refresh=t</a>. Accessed October 13, 2011.

#### SECTION 4.17 – SPECIAL DESIGNATIONS

Jette, C., A. Blotkamp, Y. Le, S. J. Hollenhorst. 2011. Joshua Tree National Park: Winter 2010. National Park Service, Fort Collins, Colorado.

## SECTION 4.18 – TRANSPORTATION AND PUBLIC ACCESS

None

## SECTION 4.19 – VISUAL RESOURCES

BLM (U.S. Department of the Interior, Bureau of Land Management).	1986a.	Visual Resource
Inventory Manual H-8410-1.		
1986b. Visual Resource Contrast Rating Manual 8431.		
1984. Visual Resource Management Manual 8400.		

#### **SECTION 4.20 – WATER RESOURCES**

- AECOM. 2010. Desert Sunlight Solar Farm Project, Final Environmental Impact Statement, Appendix G: Water Resources Studies. April 9. <a href="http://www.blm.gov/pgdata/etc/medialib/blm/ca/pdf/palmsprings/desert\_sunlight.Par.70462.File.dat/Desert%20Sunlight%20FEIS%20appendix%20G.pdf">http://www.blm.gov/pgdata/etc/medialib/blm/ca/pdf/palmsprings/desert\_sunlight.Par.70462.File.dat/Desert%20Sunlight%20FEIS%20appendix%20G.pdf</a>. Accessed October 18, 2011.
- CASQA (California Stormwater Quality Association). 2003. California Stormwater BMP Handbook Construction. NS-2: Dewatering Operations. <a href="http://www.cabmphandbooks.com/Documents/Construction/NS-2.pdf">http://www.cabmphandbooks.com/Documents/Construction/NS-2.pdf</a>. Accessed October 22, 2012.
- CEC (California Energy Commission). 2010. Genesis Solar Energy Project: Revised Staff Assessment. June 11. <a href="http://www.energy.ca.gov/2010publications/CEC-700-2010-006/CEC-700-2010-006-REV.PDF">http://www.energy.ca.gov/2010publications/CEC-700-2010-006/CEC-700-2010-006-REV.PDF</a>. Accessed October 22, 2011.

- \_\_\_\_\_\_. 2009. Application for Certification for the Genesis Solar Energy Project. November 30. <a href="http://www.energy.ca.gov/sitingcases/genesis\_solar/documents/applicant/2009-12-15\_Data\_Responses\_to\_Set\_1A\_TN-54453.pdf">http://www.energy.ca.gov/sitingcases/genesis\_solar/documents/applicant/2009-12-15\_Data\_Responses\_to\_Set\_1A\_TN-54453.pdf</a>. Accessed October 22, 2011.
- CPUC (California Public Utilities Commission). 2011. Supplemental Draft Environmental Impact Report: Devers-Palo Verde No. 2 Transmission Line Project, Colorado River Substation Expansion. Section D, Environmental Analysis. <a href="http://www.cpuc.ca.gov/environment/info/aspen/dpv2/sdeir/d\_envanalysis.pdf">http://www.cpuc.ca.gov/environment/info/aspen/dpv2/sdeir/d\_envanalysis.pdf</a>. Accessed December 9, 2011.
- CRBC (Colorado River Board of California: The Resources Agency, State of California). 2003. Lower Colorado Water Supply Project: Questions & Answers. <a href="http://www.crb.ca.gov/documents.html">http://www.crb.ca.gov/documents.html</a>. Accessed October 7, 2011.
- \_\_\_\_\_\_. 2000. California's Colorado River Water Use Plan, DRAFT. May 11. <a href="http://www.crb.ca.gov/Calif\_Plan%20May%2011%20Draft.pdf">http://www.crb.ca.gov/Calif\_Plan%20May%2011%20Draft.pdf</a>. Accessed October 7, 2011.
- DWR (California Department of Water Resources). 2004a. California's Groundwater Bulletin 118: Hydrologic Region Colorado River, Chuckwalla Valley Groundwater Basin. <a href="http://www.water.ca.gov/pubs/groundwater/bulletin\_118/basindescriptions/7-5.pdf">http://www.water.ca.gov/pubs/groundwater/bulletin\_118/basindescriptions/7-5.pdf</a>. Accessed November 9, 2011.
- enXco. 2011a. Desert Harvest Solar Plan of Development. October 28.
- PHB & Associates, Inc. 2009. Preliminary Flood Plan & Hydrology Analysis for Eagle Mountain Area, California. January 22.
- UBC (Uniform Building Code). 1997. Volume 2, Chapter 16: Structural Design Requirements.
- WorleyParsons. 2009. Technical Memorandum Groundwater Resources Cumulative Impact Analysis for Genesis Solar Power Project, Riverside County, CA. December 31. <a href="http://www.energy.ca.gov/sitingcases/genesis\_solar/documents/applicant/2009-12-31\_Cumulative\_Impact\_Analysis\_TN-54673.pdf">http://www.energy.ca.gov/sitingcases/genesis\_solar/documents/applicant/2009-12-31\_Cumulative\_Impact\_Analysis\_TN-54673.pdf</a>. Accessed October 4, 2011.

## SECTION 4.21 – SOLID AND HAZARDOUS WASTES

RCWMD (Riverside County Waste Management Department). 2011. Managing Waste for a Better Tomorrow. <a href="http://www.rivcowm.org/opencms/">http://www.rivcowm.org/opencms/</a>. Accessed September 29, 2011.

## SECTION 4.22 – IRREVERSIBLE AND IRRETRIEVABLE COMMITMENT OF RESOURCES

None

## SECTION 4.23 – SHORT-TERM VERSUS LONG-TERM PRODUCTIVITY OF THE ENVIRONMENT

None

# SECTION 4.24 – SUMMARY OF UNAVOIDABLE IMPACTS

None

## SECTION 5 - CONSULTATION, COORDINATION, AND PUBLIC PARTICIPATION

None.

# APPENDIX M – RESPONSE TO COMMENTS

National Research Council. 2008. Severe Space Weather Events — Understanding Societal and Economic Impacts: A Workshop Report. Washington D.C.

7-35