Lava Ridge Wind Project

Draft Environmental Impact Statement

January 2023

VOLUME 4f

Appendix 5. Select Visual Resources Simulations (6 of 13)

KOP 1: Minidoka National Historic Site - Visitor Center (Afternoon) - Alternative B



Prepared by:

U.S. Department of the Interior Bureau of Land Management

In Cooperation with:

National Park Service
U.S. Army Corps of Engineers
U.S. Fish and Wildlife Service
State of Idaho
Jerome County
Lincoln County
Minidoka County

Section 508 of the Rehabilitation Act of 1973 requires that the information in federal documents be accessible to individuals with disabilities. The Bureau of Land Management has made every reasonable effort to ensure that the information in this document is accessible. If you have any problems accessing the information, please contact Kasey Prestwich at kprestwich@blm.gov or (208) 732-7204.

Mission

The Bureau of Land Management's mission is to sustain the health, diversity, and productivity of public lands for the use and enjoyment of present and future generations.

U.S. Department of the Interior Bureau of Land Management 400 West F Street Shoshone, Idaho 83352

DOI-BLM-ID-T030-2021-0015-EIS

Sun and Weather

Partly

Cloudy

11-12-21

Date:

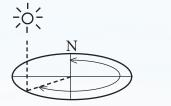
Photo Time: **3:55 pm**

Visibility:

Good Poor

Air Quality: Good

Sun Azimuth:



229.95°

Sun Angle:

13.08°

Lighting Angle on Project:

Side Lit

Wind:

10 mph

Temperature (°F):

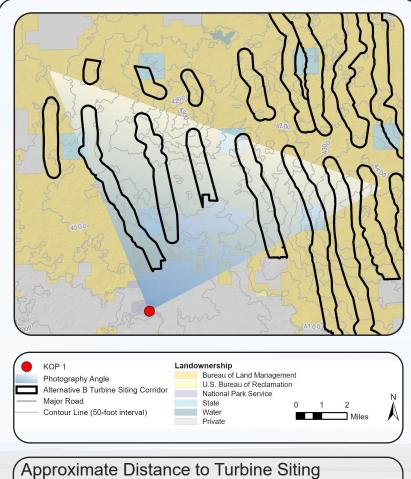
47°F


Turbines facing 270 degrees westward

Turbine Paint Color Approximated in Simulation Process: RAL Color Standard (RAL Number 7035 [Light Grey])

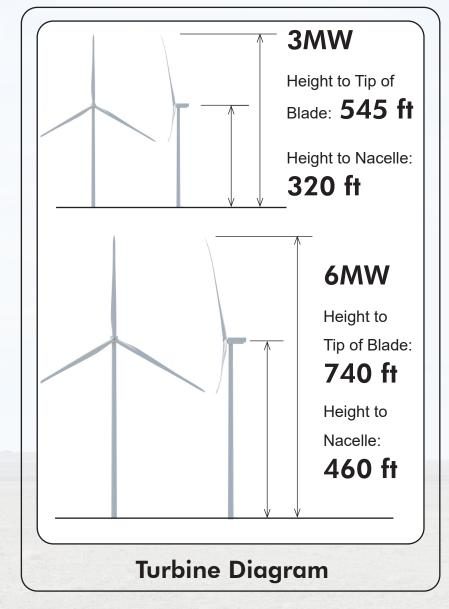
Simulation was prepared using information provided by client. Locations, colors, and heights may vary based on final engineering and design.

Lava Ridge Wind EIS – Alternative B





Project Location





KOP 1: Minidoka National Historic Site – Visitor Center

Base Photographic Documentation

Latitude (°): **42.679207**

Longitude (°): -114.24372

Viewpoint Elevation (ft): 3970

Camera Height (meters): 1.5

Camera Heading (degrees):

20

Camera Make & Model:

Nikon D5600

Camera Sensor Size (mm):

23.6 x 15.6

Crop Factor:

1.53

Lens Make & Model:

AF-P Nikkor

Lens Focal Length (mm):

32

Image Size (pixels):

6000 x 4000


Single frame simulation approximates 50mm full frame equivalent.

Viewing Instructions: Printed at 100% the resulting simulation is 16 inches wide by 10 inches high. At this size and focal length, the simulation should be viewed at arms length (24 inches). If viewed on a computer monitor, scale should be 100%.














Sun and Weather

Partly

Cloudy

11-12-21

Date:

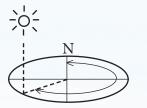
Photo Time: **3:55 pm**

Visibility:

Good Poor

Air Quality: Good

Sun Azimuth:



229.95°

Sun Angle:

13.08°

Lighting Angle on Project:

Side Lit

Wind:

10 mph

Temperature (°F):

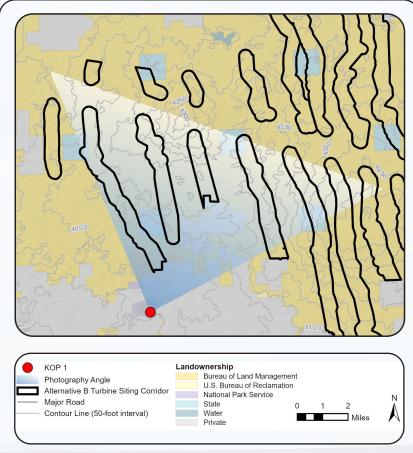
47°F

Turbines are oriented for simulated worst case condition at 210 degrees southwest for approximately 2% of year.

Turbine Paint Color Approximated in Simulation Process: RAL Color Standard (RAL Number 7035 [Light Grey])

Simulation was prepared using information provided by client. Locations, colors, and heights may vary based on final engineering and design.

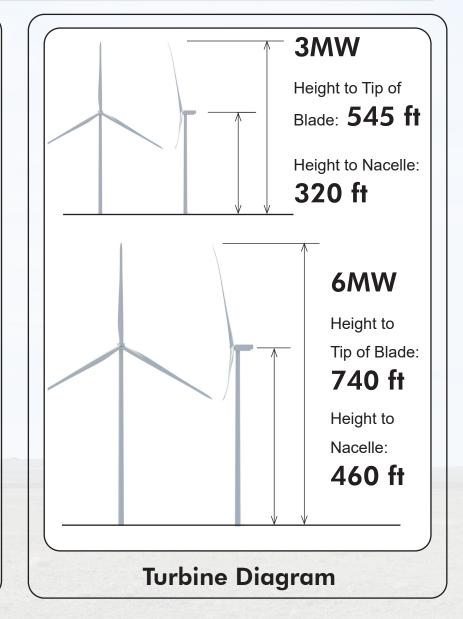
Lava Ridge Wind EIS - Alternative B - Worst Case Scenario



Approximate Distance to Turbine Siting Corridor:

1.7 miles

Project Location





KOP 1: Minidoka National Historic Site – Visitor Center

Base Photographic Documentation

Latitude (°): **42.679207**

Longitude (°): -114.24372

Viewpoint Elevation (ft): 3970

Camera Height (meters): 1.5

Camera Heading (degrees):

20

Camera Make & Model:

Nikon D5600

Camera Sensor Size (mm):

23.6 x 15.6

Crop Factor:

1.53

Lens Make & Model:

AF-P Nikkor

Lens Focal Length (mm):

32

Image Size (pixels):

6000 x 4000

Single frame simulation approximates 50mm full frame equivalent.

Viewing Instructions: Printed at 100% the resulting simulation is 16 inches wide by 10 inches high. At this size and focal length, the simulation should be viewed at arms length (24 inches). If viewed on a computer monitor, scale should be 100%.







KOP 1: Minidoka National Historic Site Visitor Center (3MW) - Simulated Worst Case Condition - Alt. B



KOP 1: Minidoka National Historic Site Visitor Center (3MW) - Simulated Worst Case Condition Project Orientation - Alt. B



KOP 1: Minidoka National Historic Site Visitor Center (6MW) - Simulated Worst Case Condition - Alt. B



KOP 1: Minidoka National Historic Site Visitor Center (6MW) - Simulated Worst Case Condition Project Orientation - Alt. B