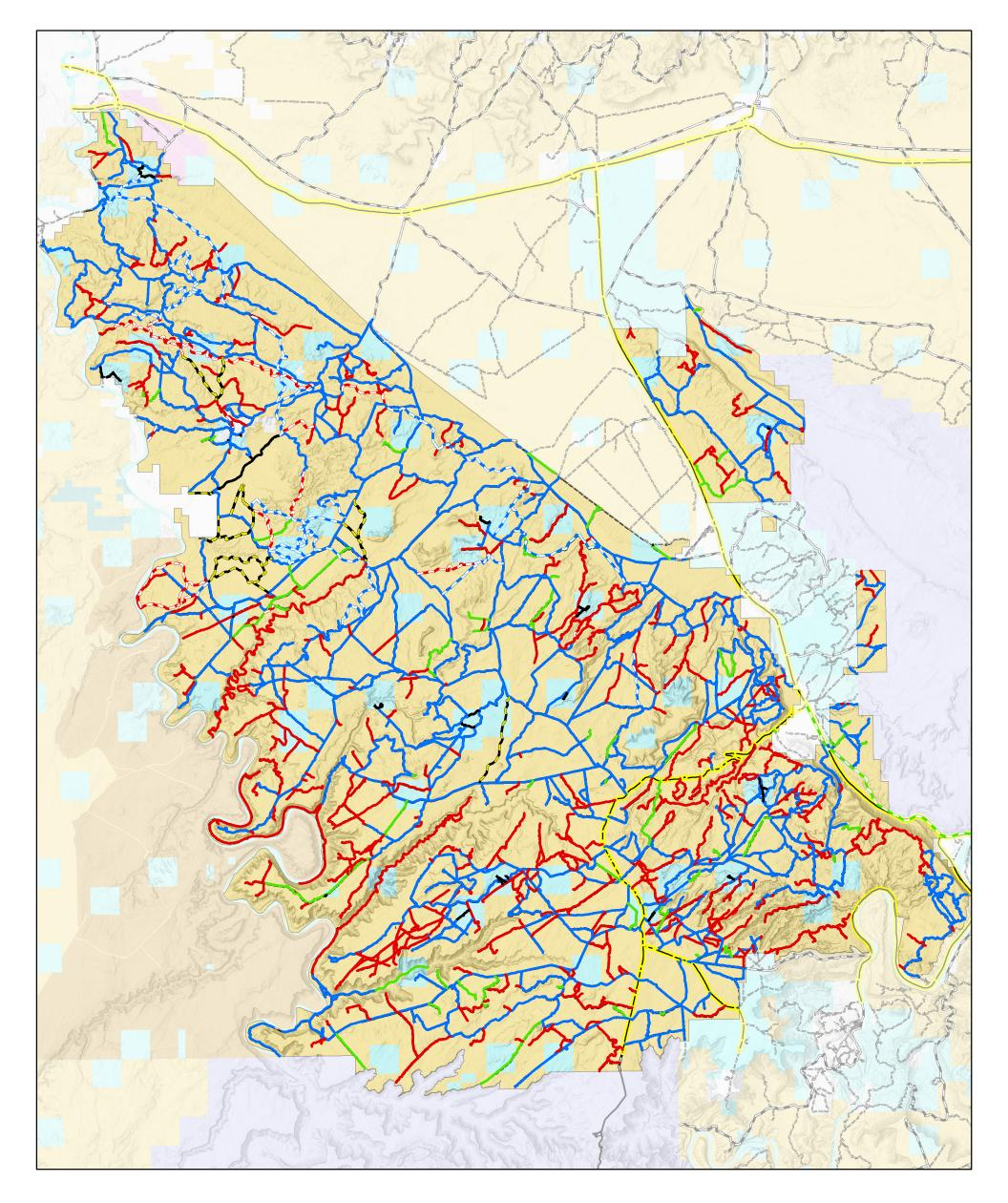
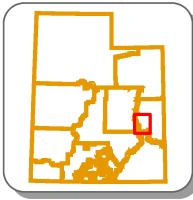
Labyrinth/Gemini Bridges Travel Management Plan Alternative B, Updated February 25, 2022



Location Map Utah BLM Field Office Boundaries



Date: 2/25/2022

Full-Sized Vehicle Transportation Plan Alt B

- Open

Administravice and Authorized Use Only

Closed

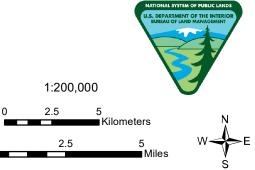
- Not Assessed (Non-BLM Route)

Other Vehicle Transportation Plan Alt B

- ---- Limited, Single Track
- Limited, Vehicles Under 50 inches
- ---- Limited, Class I E-bikes Only
- Closed
- BLM Wilderness Area
- Bureau of Land Management (BLM)
- Military Reservations and Corps of Engineers
- National Park Service (NPS)

Private

- State
- State Parks and Recreation
- State Wildlife Reserve/Management Area



No warranty is made by the Bureau of Land Management as to the accuracy, reliability, or completeness of these data for individual use or aggregate use with other data.

0